

# City of Albuquerque Paseo del Norte and Unser Boulevard Cross Section Study

December 2019



## Table of Contents

Introduction	1
Project Area and Background	1
Existing Conditions	2
Typical Roadway Sections	2
Paseo del Norte	2
Unser Boulevard	5
Intersection Geometry	8
Paseo del Norte	8
Unser Boulevard	8
Right of Way	9
Speed	9
Traffic Conditions	10
Traffic Analysis	10
Proposed Conditions	12
2040 Traffic Conditions	12
Traffic Analysis	12
Proposed Roadway Improvement Alternatives	16
Pertinent Regional/Local Planning Documents	16
Volcano Heights Sector Development Plan	17
Proposed Alternative Roadway Sections	20
No-Build Alternatives	20
Paseo del Norte	20
Unser Boulevard	20
Full-Build Alternatives	21
Paseo del Norte	21
Unser Boulevard	23
Interim-Build Alternatives	26
Paseo del Norte Interim-Build 1A	26
Paseo del Norte Interim-Build 2A	26
Paseo del Norte Interim-Build 2B	26
Unser Boulevard Interim-Build 1A	29



Unser Boulevard Interim-Build 1B	
Unser Boulevard Interim-Build 2A	29
Unser Boulevard Interim-Build 2B	
Unser Boulevard Interim-Build 3A	29
Unser Boulevard Interim-Build 3B	
Intersection Geometry	
Analysis of Proposed Alternatives	35
Evaluation Criteria	35
Traffic Operations: Capacity/LOS	35
No-Build Alternatives	35
Full-Build Alternatives	
Interim-Build Alternatives	
Safety	
No-Build Alternatives	
Full-Build Alternatives	
Interim-Build Alternatives	
Complete Streets (Multi-Modal Benefits)	
No-Build Alternatives	
Full-Build Alternatives	
Interim-Build Alternatives	
Plan Compliance	
No-Build Alternatives	
Full-Build Alternatives	
Interim-Build Alternatives	
Supports Future Development	
No-Build Alternatives	
Full-Build Alternatives	
Interim-Build Alternatives	
Environmental Considerations	
Utilities	
No-Build Alternatives	
Full-Build Alternatives	
Interim-Build Alternatives	



Right of Way (ROW)	38
No-Build Alternatives	38
Full-Build Alternatives	38
Interim-Build Alternatives	
Costs (Construction and Right of Way)	40
Summary and Recommendations	43
Available Funding	43
Recommendations	43
Implementation Plan	44
Paseo del Norte	44
Unser Boulevard	44

## List of Figures

Figure 1: Project Study Area1
Figure 2: Paseo del Norte Existing Typical Section Segments
Figure 3: Paseo del Norte – Rainbow Boulevard to Universe Boulevard Typical Section 1
Figure 4: Paseo del Norte – Universe Boulevard to Avenida de Jaimito <b>Typical Section 2</b>
Figure 5: Paseo del Norte – Avenida de Jaimito to approximately 850-ft west of Kimmick Drive <b>Typical</b>
Section 3
Figure 6: Paseo del Norte – Approximately 850-ft west of Kimmick Drive to Calle Norteña Typical Section
4
Figure 7: Unser Boulevard Existing Typical Section Segments5
Figure 8: Unser Boulevard – Kimmick Drive to Avenida de Jaimito <b>Typical Section 1</b>
Figure 9: Unser Boulevard – Avenida de Jaimito to Paseo del Norte <b>Typical Section 2</b>
Figure 10: Unser Boulevard – Paseo del Norte to Big Rock Drive/Cold Creek Avenue;
Figure 11: Unser Boulevard. – Big Rock Drive/Cold Creek Avenue to Approx. 1500-ft south of Paradise
Boulevard Typical Section 47
Figure 12: 2017 Average Weekday Traffic Volumes10
Figure 13: 2040 Estimated LOS – 35 mph and 40 mph Posted Speed15
Figure 14: VHSDP 10.0 Street Standards17
Figure 15: VHSDP ST7.1 Urban Boulevard A (Paseo del Norte & Unser Boulevard)18
Figure 16: VHSDP ST7.3 Urban Boulevard C (Unser Boulevard)18
Figure 16: VHSDP ST7.3 Urban Boulevard C (Unser Boulevard)18
Figure 16: VHSDP ST7.3 Urban Boulevard C (Unser Boulevard)18 Figure 17: VHSDP ST7.4 Urban Boulevard D (Paseo del Norte)19
Figure 16: VHSDP ST7.3 Urban Boulevard C (Unser Boulevard)18Figure 17: VHSDP ST7.4 Urban Boulevard D (Paseo del Norte)19Figure 18: Paseo del Norte Alternative 1 (Based on ST7.1 – Urban Boulevard A)21
Figure 16: VHSDP ST7.3 Urban Boulevard C (Unser Boulevard)18Figure 17: VHSDP ST7.4 Urban Boulevard D (Paseo del Norte)19Figure 18: Paseo del Norte Alternative 1 (Based on ST7.1 – Urban Boulevard A)21Figure 19: Paseo del Norte Alternative 2 (Based on ST7.4 – Urban Boulevard D)22
Figure 16: VHSDP ST7.3 Urban Boulevard C (Unser Boulevard)18Figure 17: VHSDP ST7.4 Urban Boulevard D (Paseo del Norte)19Figure 18: Paseo del Norte Alternative 1 (Based on ST7.1 – Urban Boulevard A)21Figure 19: Paseo del Norte Alternative 2 (Based on ST7.4 – Urban Boulevard D)22Figure 20: Unser Boulevard Alternative 1 (Based on ST7.1 – Urban Boulevard A)23







Figure 24: Paseo del Norte Transitional-Build 2A and 2B	28
Figure 25: Unser Boulevard Transitional-Build 1A and 1B	31
Figure 26: Unser Boulevard Transitional-Build 2A and 2B	
Figure 27: Unser Boulevard Transitional-Build 3A and 3B	33
Figure 28: Paseo del Norte and Unser Boulevard Right of Way Needs	39

### List of Tables

Table 1: Existing Roadway Right of Way	9
Table 2: 2017 Estimated LOS	
Table 3: No-Build 2040 Level of Service	12
Table 4: 2040 Estimated Build LOS – 35 mph Posted Speed	13
Table 5: 2040 Estimated Build LOS – 40 mph Posted Speed	14
Table 6: Full-Build Conceptual Cost Estimate	40
Table 7: Interim-Build Conceptual Cost Estimate	41
Table 8: Right of Way Acquisition Conceptual Cost Estimate	42

## Appendix

Appendix A – FDOT Quality/Level of Service Handbook Tables
Appendix B – MRCOG 2040 Travel Demand Model Output
Appendix C – Pertinent Regional/Local Planning Documents



#### Introduction

This study documents the Paseo del Norte and Unser Boulevard Cross Section Study – Roadway and Cross Section Plan for Paseo del Norte from Calle Norteña to Rainbow Boulevard, and Unser Boulevard from Kimmick Drive to Paradise Boulevard. The City of Albuquerque has requested a review and analysis of the existing facilities, alternatives for adding capacity and improving the functionality of the roadways (in the interim condition as well as the full build), and preparation of a summary report of options and actions for the City.

#### Project Area and Background

The Paseo del Norte and Unser Boulevard Cross Section Study area is located west of Golf Course Road and north of Rainbow Boulevard in Albuquerque, New Mexico. Paseo del Norte is a two-lane, urban principal arterial that runs east-west. Calle Norteña intersects Paseo del Norte on the east end of the study area at a T-intersection. Rainbow Boulevard intersects Paseo del Norte on the west end of the study area at a signalized cross-intersection. Unser Boulevard is a two-lane, urban principal arterial that runs northsouth and intersects Paseo del Norte approximately one-mile north of Kimmick Drive. Kimmick Drive intersects Unser Boulevard on the south end of the study area at a T-intersection. Paradise Boulevard intersects Unser Boulevard on the north end of the study area at a signalized cross-intersection. See **Figure 1** for a map of the project study area.



Figure 1: Project Study Area



#### **Existing Conditions**

#### Typical Roadway Sections

The existing typical roadway sections for Paseo del Norte and Unser Boulevard are as described below.

#### Paseo del Norte

Paseo del Norte from Universe Boulevard to Calle Norteña is currently a two-lane roadway, while it is a four-lane roadway between Kimmick Drive to Calle Norteña. Figure 2 illustrates the typical section segments, which are described below.



Figure 2: Paseo del Norte Existing Typical Section Segments

#### Paseo del Norte – Rainbow Boulevard to Universe Boulevard (Typical Section 1)

The existing typical section consists of the two 12-ft wide driving lanes with 1-ft to 3-ft wide shoulders on each side. The location of the existing driving lanes would be on the north half of the full-build roadway section, and would become the future westbound lanes. See Figure 3.



#### Existing Paseo del Norte Rainbow Boulevard to Universe Boulevard

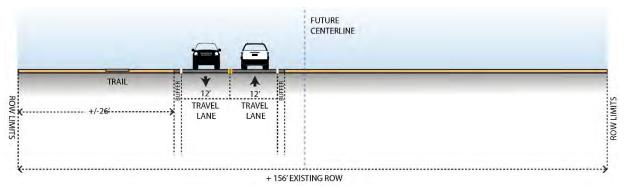


Figure 3: Paseo del Norte – Rainbow Boulevard to Universe Boulevard **Typical Section 1** 

#### Paseo del Norte – Universe Boulevard to Avenida de Jaimito (Typical Section 2)

The existing typical section consists of two 12-ft wide driving lanes with 1-ft wide shoulders on each side, separated by a 20-ft wide raised median. The City constructed the middle portion of the full-build roadway section, and this two-lane roadway is the inside eastbound and westbound lanes. It includes median curb and gutter, and a flexible pavement section (7" Superpave Asphalt, 10" Aggregate Base Course, 12" Subgrade Prep). See Figure 4.



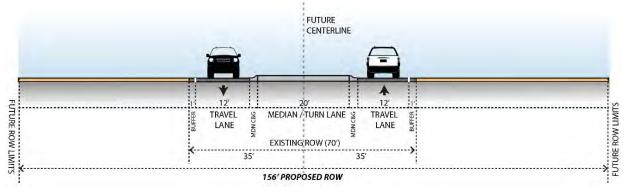


Figure 4: Paseo del Norte – Universe Boulevard to Avenida de Jaimito **Typical Section 2** 

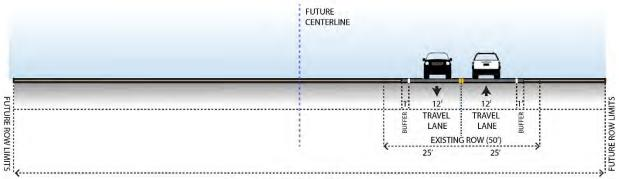
#### Paseo del Norte – Avenida de Jaimito to Calle Norteña (Typical Sections 3 & 4)

The existing typical section consists of the two 12-ft wide driving lanes with 2-ft wide shoulders on each side. The location of the existing driving lanes would be on the south half of the full-build roadway section, and this two-lane roadway will become part of the future eastbound lanes. It includes a flexible pavement section (4" Superpave Asphalt, 12" Subgrade Prep). See Figure 5.

Approximately 850-ft west of Kimmick Drive, the typical section transitions into four 12-ft wide driving lanes with standard curb and gutter on the south side. See Figure 6.



#### Existing Paseo del Norte Avenida de Jaimito to Approx. 850-ft west of Kimmick Dr



156' PROPOSED ROW

Figure 5: Paseo del Norte – Avenida de Jaimito to approximately 850-ft west of Kimmick Drive **Typical Section 3** 

#### Existing Paseo del Norte Approx. 850-ft west of Kimmick Dr to Calle Norteña

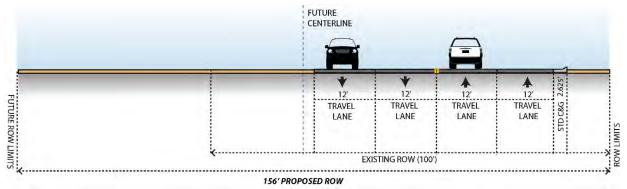


Figure 6: Paseo del Norte – Approximately 850-ft west of Kimmick Drive to Calle Norteña **Typical Section 4** 



#### Unser Boulevard

Unser Boulevard from Rainbow Boulevard to Kimmick Drive is currently a four-lane roadway with it transitioning to two-lanes just north of Kimmick Drive. The two-lane roadway continues from there to Paradise Boulevard. **Figure 7** illustrates the Unser Boulevard typical section segments, which are described below.



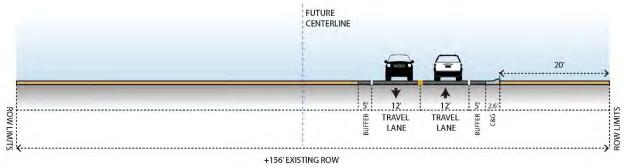
Figure 7: Unser Boulevard Existing Typical Section Segments

#### Unser Boulevard – Kimmick Drive to Avenida de Jaimito (Typical Section 1)

The existing typical section consists of the two 12-ft wide driving lanes with 5-ft wide shoulders on each side. The City constructed the east half of the full-build roadway section, and this two-lane roadway will become the future northbound lanes. It includes standard curb and gutter on the east side, and a flexible pavement section (5" Superpave Asphalt, 8" Aggregate Base Course, 12" Subgrade Prep). See Figure 8.



#### Existing Unser Blvd Kimmick Drive to Avenida de Jaimito





#### Unser Boulevard – Avenida de Jaimito to Paseo del Norte (Typical Section 2)

The existing typical section consists of the two 12-ft wide driving lanes with 2-ft wide shoulders on each side, separated by a 27-ft wide raised median. The City constructed the middle portion of the full-build roadway section, and this two-lane roadway is the inside northbound and southbound lanes. It includes median curb and gutter, and a flexible pavement section (5" Superpave Asphalt, 8" Aggregate Base Course, 12" Subgrade Prep). See Figure 9.

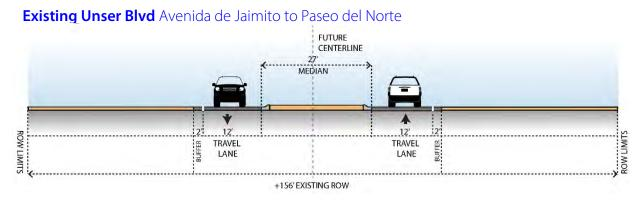


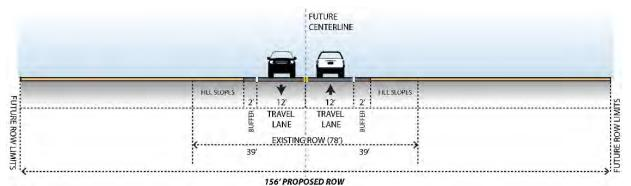
Figure 9: Unser Boulevard – Avenida de Jaimito to Paseo del Norte **Typical Section 2** 

#### Unser Boulevard – Paseo del Norte to Big Rock Drive/Cold Creek Avenue (Typical Section 3)

The existing typical section consists of the two 12-ft wide driving lanes with 2-ft wide shoulders on each side. This portion of Unser Boulevard was constructed as a temporary roadway at the center of the proposed right of way. It may be able to be used as part of the future roadway typical section, possibly as the Median/BRT lane. It includes a temporary flexible pavement section (3" Superpave Asphalt, 12" Subgrade Prep). See **Figure 10**. *Note:* While Unser Boulevard does not intersect with Big Rock Drive or Cold Creek Avenue, we have used these roadways as the limit to describe this existing typical section. Big Rock Drive is located at the south end of the Boulder's residential development. The Boulder's is located at the south end of the Sundance Estates residential development. Sundance Estates is located on the east side of Unser Boulevard and south of Paradise Boulevard. Big Rock Drive/Cold Creek Avenue is located approximately 900-ft south of Boulder Trail Place/Blue Feather Avenue.



## **Existing Unser Blvd** Paseo del Norte to Big Rock Dr/Cold Creek Ave, and 1500-ft south of Paradise Blvd to Paradise Blvd

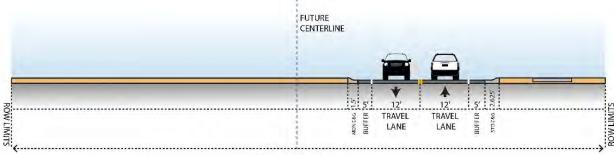




#### Unser Boulevard – Big Rock Drive/Cold Creek Avenue to Paradise Boulevard (Typical Sections 4 & 3)

From Big Rock Drive/Cold Creek Avenue to approximately 1500-ft south of Paradise Boulevard, the existing typical section consists of the two 12-ft wide driving lanes with 5-ft wide shoulders on each side. The Developer constructed the east half of the full-build roadway section, and this two-lane roadway will become the future northbound lanes. It includes standard curb and gutter on the east side and median curb and gutter on the west side. See **Figure 11**. Approximately 1500-ft south of Paradise Boulevard, the typical section transitions into two 12-ft wide driving lanes with 2-ft wide shoulders on each side. It includes a temporary flexible pavement section (3" Superpave Asphalt, 12" Subgrade Prep). See **Figure 10**.


#### Existing Unser Blvd Big Rock Dr/Cold Creek Ave to 1500-ft south of Paradise Blvd



156' EXISTING ROW

Figure 11: Unser Boulevard. – Big Rock Drive/Cold Creek Avenue to Approx. 1500-ft south of Paradise Boulevard Typical Section 4





#### Intersection Geometry

#### Paseo del Norte

Paseo del Norte has several side street intersections, four (4) of which are signalized along the corridor. The signalized intersections at Rainbow Boulevard, Universe Boulevard, and Unser Boulevard all include left turn and right turn lanes, and are cross intersections.

The signalized intersection at Kimmick Drive includes only left turn lanes and is a T intersection. The signal equipment is in place but the signal itself is not in operation. It is our understanding that the signal will be put into operation once it is warranted.

The remaining unsignalized intersections include Calle Plata with stop control, and Calle Norteña is a rightin/right-out T intersection, with stop control.

#### Unser Boulevard

Unser Boulevard has several side street intersections along the corridor that both improved (paved) and unimproved, two (2) of which are signalized along the corridor. The signalized intersection at Paseo del Norte includes left turn and right turn lanes. The signalized intersection at Paradise Boulevard includes left turn lanes on all legs, but right turn lanes only on the east and north approaches. Both signalized intersections are cross intersections.

The remaining unsignalized intersections are stop controlled on the side street. The intersection at Kimmick Drive is a right-in/right-out T intersection, and the intersection at Rosa Parks Road is a full access T intersection without left turn lanes. The intersection at Boulder Trail Place/Blue Feather Avenue is a cross intersection.

Several platted roadways in this area have been bladed and these dirt roads are used by property owners and other entities. Some intersect Unser Boulevard and include Avenida de Jaimito and Junipero Road.



#### Right of Way

The existing right of way (ROW) for each roadway varies along the corridor as described in **Table 1** and as shown in the existing typical roadway sections in the previous section.

Table 1:	Existina	Roadway	Riaht	of Wav
TUDIC 1.	Existing	nouuvuy	ingine	oj vvay

From	From To		Discussion		
Paseo del Norte					
Rainbow Blvd	Universe Blvd	156-ft	Existing PDN Typical Section 1		
Universe Blvd	Universe Blvd Unser Blvd		Existing PDN Typical Section 2 *ROW east of Universe Blvd varies (134-ft to 70-ft).		
Unser Blvd	1400-ft west of Calle Plata		Existing PDN Typical Section 2		
1400-ft west of Calle Plata Calle Plata		80-ft to 50-ft	Existing PDN Typical Section 3		
Calle Plata Calle Norteña		80-ft	Existing PDN Typical Sections 4		
Unser Boulevard					
Kimmick Dr	Avenida de Jaimito	+156-ft	Existing Unser Typical Section 1 *ROW varies from 156-ft to +182.5-ft		
Avenida de Jaimito	ida de Jaimito Paseo del Norte		Existing Unser Typical Section 2		
Paseo del Norte	Paseo del Norte Big Rock Dr/Cold Creek Ave		Existing Unser Typical Section 3		
Big Rock Dr/Cold Creek Ave	Paradise Blvd	156-ft	Existing Unser Typical Sections 3 and 4		

#### Speed

Within the study area, both Paseo del Norte and Unser Boulevard have posted speed limits of 35 mph.





#### Traffic Conditions

2017 Average Weekday Traffic (AWDT) volumes were obtained from the Mid-Region Council of Government (MRCOG), shown in Figure 12. Within the study area, the AWDT volumes on Paseo del Norte range from 10,600 to 17,200 and the AWDT volumes on Unser Boulevard range from 11,600 to 16,600.

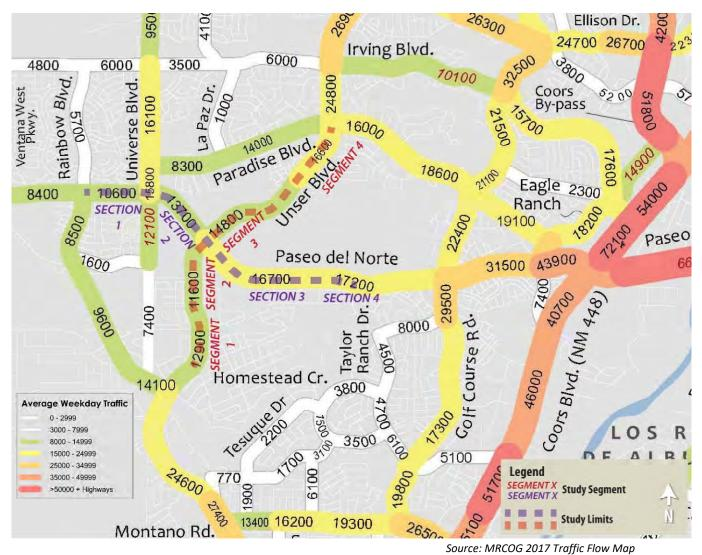


Figure 12: 2017 Average Weekday Traffic Volumes

#### Traffic Analysis

The Florida Department of Transportation (FDOT) Quality/Level of Service Handbook was used as a planning level guide to determine what the level of service (LOS) is for both corridors. This can be found in **Appendix A**. The estimated LOS of the Paseo del Norte and Unser Boulevard corridors are summarized in **Table 2**.

Paseo del Norte, as a two-lane roadway east of Unser Boulevard, is operating at an estimated LOS F with 2017 AWDT volumes. Unser Boulevard, north of Paseo del Norte, is operating at an estimated LOS F with 2017 AWDT volumes as well.



Table	2:	2017	Estimated	105
IUDIC	<u> </u>	201/	Lotiniated	205

	Number	Crood		Exclusive	Exclusive	Median &		FDOT LO	5 Table	2017 Existin	g LOS
	of Lanes	Speed Limit (mph)	Median Type	Left Turns	Right Turns	Turn Lane Adjustments	LOS	Volume	Volume with Adjustment	2017 AWDT Volume	LOS
Paseo del No	orte					·					
Segment 1	2	35	Undivided	Yes	Yes	+5%	С	7,300	7,665	10,600	D
Segment 2	2	35	Divided	Yes	Yes	+5%	С	7,300	7,665	13,700	D
Segment 3	2	35	Divided	Yes	Yes	+5%	E	15,600	16,380	16,700	F
Segment 4	4	35	Divided	Yes	No		D	32,400	32,400	17,200	D
Unser Boule	vard										
Segment 1	2	35	Undivided	Yes	Yes	+5%	C	7,300	7,665	12,900	D
Segment 2	2	35	Undivided	Yes	Yes	+5%	С	7,300	7,665	11,600	D
Segment 3	2	35	Undivided	No	No	-20%	E	15,600	12,480	14,800	F
Segment 4	2	35	Undivided	Yes	Yes	+5%	E	15,600	16,380	16,600	F



#### Proposed Conditions

#### 2040 Traffic Conditions

MRCOG provided the 2040 Travel Demand Model output for the study area. In the model, it is assumed that both, Paseo del Norte and Unser Boulevard would be four-lane facilities in 2040. It is noted that transit is not fully considered in the model. The 2040 Travel Demand Model output can be found in **Appendix B**.

#### Traffic Analysis

#### No-Build Level of Service

The No-Build LOS describes how the roadway would operate in the future without improvements. Because a 2040 model with Paseo del Norte and Unser Boulevard as two-lane facilities was not available from the MRCOG, we elected to use the 2040 Travel Demand Model output for the No-Build LOS analysis. While this is not ideal, it provides a starting point for the approximation of the LOS for the No-Build. The caveats to this are that the 2040 model includes improvements to the roadway network that may or may not be constructed, including Paseo del Norte and Unser Boulevard as four (4) lane roadways, construction of Loop Road and Transit Boulevard, among others. Because of these assumptions, the volumes on Unser Boulevard actually go down. The following LOS are determined using the estimated 2040 Daily Volume from the MRCOG Travel Demand Model.


	Number	Speed		Exclusive	Exclusive	Median &		FDOT LOS	S Table	2040 Existing LOS	
	of Lanes	Limit (mph)	Median Type	Left Turns	Right Turns	Turn Lane Adjustments	LOS	Volume	Volume with Adjustment	2040 Daily Volume	LOS
Paseo del No	orte										
Segment 1	2	35	Undivided	Yes	Yes	+5%	E	15,600	16,380	16,660	F
Segment 2	2	35	Divided	Yes	Yes	+5%	E	15,600	16,380	31,550	F
Segment 3	2	35	Divided	Yes	Yes	+5%	E	15,600	16,380	31,050	F
Segment 4	4	35	Divided	Yes	No		E	33,800	33,800	34,997	F
Unser Boule	vard										
Segment 1	2	35	Undivided	Yes	Yes	+5%	С	7,300	7,665	14,560	D
Segment 2	2	35	Undivided	Yes	Yes	+5%	С	7,300	7,665	14,420	D
Segment 3	2	35	Undivided	No	No	-20%	С	7,300	5,840	11,080	D
Segment 4	2	35	Undivided	Yes	Yes	+5%	С	7,300	7,665	12,490	D

			-
Table 3.	No-Ruild	2040 Level	of Service
10010 01	neo buna	2010 20001	0, 00, 000

Under this no-build scenario with the caveats described previously with regard to the traffic volumes shown, all segments of Paseo del Norte operate at an unacceptable LOS F in 2040.

Under this no-build scenario with the caveats described previously and noting that the volumes on Unser Boulevard go down, all segments of Unser Boulevard appear to operate at an acceptable LOS D in 2040, though Segments 1 and 2 are near volumes for LOS E (15,540, after +5% adjustment).





#### Build Level of Service – 35 mph Posted Speed

The Build LOS describes how the roadway would operate in the future with improvements that include four driving lanes (two driving lanes in each direction), exclusive left turn and right turn lanes, a raised median, and a maintenance of the 35 mph posted speed. Based on the *FDOT Quality/Level of Service Handbook*, the estimated 2040 LOS of the Paseo del Norte and Unser Boulevard corridors, with a posted speed limit of 35 mph, are summarized in **Table 4** and shown in **Figure 13**.

	Number	Snood		Exclusive	Exclusive	Median &	FDOT LOS Table		2040 4-Lane LOS		
	of Lanes	Speed Limit (mph)	Median Type	Left Turns	Right Turns	Turn Lane Adjustments	LOS	Volume	Volume with Adjustment	2040 Daily Volume	LOS
Paseo del Norte											
Segment 1	4	35	Divided	Yes	Yes	+5%	С	14,500	15,225	16,660	D
Segment 2	4	35	Divided	Yes	Yes	+5%	С	14,500	15,225	31,550	D
Segment 3	4	35	Divided	Yes	Yes	+5%	С	14,500	15,225	31,050	D
Segment 4	4	35	Divided	Yes	Yes	+5%	D	32,400	34,020	34,997	Е
Unser Boulevard											
Segment 1	4	35	Divided	Yes	Yes	+5%	С	14,500	15,225	14,560	С
Segment 2	4	35	Divided	Yes	Yes	+5%	С	14,500	15,225	14,420	С
Segment 3	4	35	Divided	Yes	Yes	+5%	С	14,500	15,225	11,080	С
Segment 4	4	35	Divided	Yes	Yes	+5%	С	14,500	15,225	12,490	С

#### Table 4: 2040 Estimated Build LOS – 35 mph Posted Speed

In 2040, Paseo del Norte east of Kimmick Drive (Segment 4) is anticipated to operate at an estimated LOS E, but is close to the threshold for LOS D. The remaining segments of Paseo del Norte are anticipated to operate at an acceptable LOS D. Unser Boulevard is anticipated to operate at an estimated LOS C in 2040. If transit is present within the study area in 2040, the volumes may decrease, which would improve the LOS.

#### Build Level of Service – 40 mph Posted Speed

The Build LOS describes how the roadway would operate in the future with improvements that include four driving lanes (two driving lanes in each direction), exclusive left turn and right turn lanes, a raised median, and an increase in the posted speed to 40 mph. Based on the *FDOT Quality/Level of Service Handbook*, the estimated 2040 LOS of the Paseo del Norte and Unser Boulevard corridors, with a posted speed limit of 40 mph, are summarized in **Table 5** and shown in **Figure 13**.



	Number	Speed		Exclusive	Exclusive	Median &	FDOT LOS Table		2040 4-Lane LOS		
	of Lanes	Speed Limit (mph)	Median Type	Left Turns	Right Turns	Turn Lane Adjustments	LOS	Volume	Volume with Adjustment	2040 Daily Volume	LOS
Paseo del Norte											
Segment 1	4	40	Divided	Yes	Yes	+5%	С	37,900	39,795	16,660	С
Segment 2	4	40	Divided	Yes	Yes	+5%	С	37,900	39,795	31,550	С
Segment 3	4	40	Divided	Yes	Yes	+5%	С	37,900	39,795	31,050	С
Segment 4	4	40	Divided	Yes	Yes	+5%	С	37,900	39,795	34,997	С
Unser Boulevard											
Segment 1	4	40	Divided	Yes	Yes	+5%	С	37,900	39,795	14,560	C
Segment 2	4	40	Divided	Yes	Yes	+5%	С	37,900	39,795	14,420	С
Segment 3	4	40	Divided	Yes	Yes	+5%	С	37,900	39,795	11,080	С
Segment 4	4	40	Divided	Yes	Yes	+5%	С	37,900	39,795	12,490	С

Table 5: 2040 Estimated	Build IOS - 40 mph	Posted Sneed
Tuble J. 2040 Estimated	Dunu LOS 40 mpn	i osteu speeu

In 2040, both the Paseo del Norte and Unser Boulevard corridors are anticipated to operate at LOS C, with a posted speed limit of 40 mph.








Figure 13: 2040 Estimated LOS – 35 mph and 40 mph Posted Speed



#### Proposed Roadway Improvement Alternatives

Based on the MRCOG 2040 Travel Demand model and the traffic analysis completed in the previous section, both the Paseo del Norte and Unser Boulevard corridors will need to be four-lane facilities to manage the traffic needs.

#### Pertinent Regional/Local Planning Documents

The design of major roadways such as Paseo del Norte and Unser Blvd is defined by several regional and municipal planning documents, including MRCOG's MTP and the Albuquerque-Bernalillo County Comprehensive Plan as well as the City's Integrated Development Ordinance (IDO). In addition, the Volcano Heights Section Development Plan and Volcano Cliffs Sector Development Plan have been approved and included as part of the IDO. It includes street standards for Paseo del Norte and Unser Boulevard and is therefore used as the basis of design for the proposed roadway improvement alternatives. See Appendix C for additional information on the pertinent regional/local planning documents.

The groundwork for the Proposed Alternative Roadway Sections began with the following studies and documents:

- Volcano Heights and Volcano Cliffs Sector Development Plans and the Street Standard sections presented in the respective plans
- Mid-Region Council of Governments (MRCOG) Long-Range Transportation System (LRTS) Guide
- Albuquerque-Bernalillo County Comprehensive Plan (Comp Plan)
- City of Albuquerque Development Process Manual (DPM) lays out the specific policies supporting the recommendations of the Comp Plan.

In each sector plan (Volcano Heights Sector Development Plan and the Volcano Cliffs Sector Development Plan) the Street Standards are consistent, and they are presented in the following section.

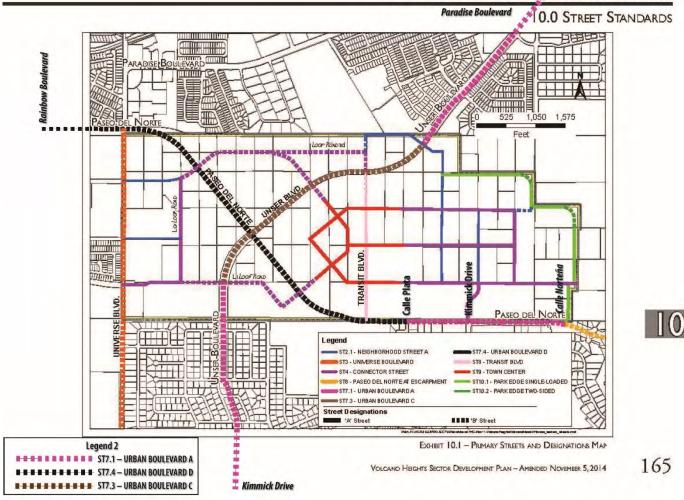
Paseo del Norte and Unser Boulevard are classified as Regional Principal Arterial roadways per the MRCOG 2015 Long Range Transportation System Guide (LRTS Guide). Paseo del Norte, from the east end of the study area to the future Transit Boulevard, and Unser Boulevard, from the future Transit Boulevard to Paradise Boulevard, are designated as Bus Rapid Transit (BRT) also per the LRTS Guide. See **Figure 15** for the location of the future Transit Boulevard.



## City of Albuquerque ROUE Paseo del Norte and Unser Boulevard

#### Volcano Heights Sector Development Plan

The Volcano Heights Sector Development Plan – Amended November 5, 2014 (VHSDP) provides a map of the proposed Street Standard sections for the study area (Figure 14); and they include ST7.1 – Urban Boulevard A, ST7.3 – Urban Boulevard C, and ST7.4 – Urban Boulevard D. See Figures 15, 16, and 17.



#### CHAPTER III: STREET AND STREETSCAPE STANDARDS

Figure 14: VHSDP 10.0 Street Standards



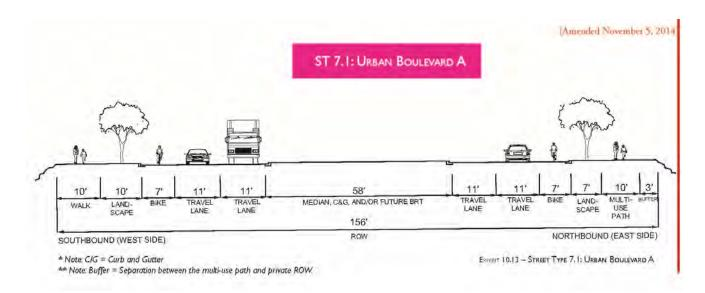
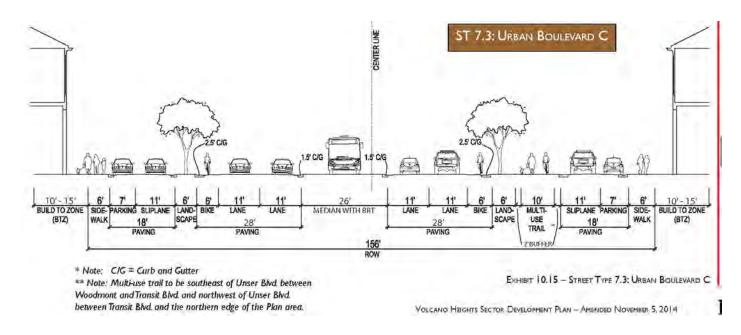


Figure 15: VHSDP ST7.1 Urban Boulevard A (Paseo del Norte & Unser Boulevard)







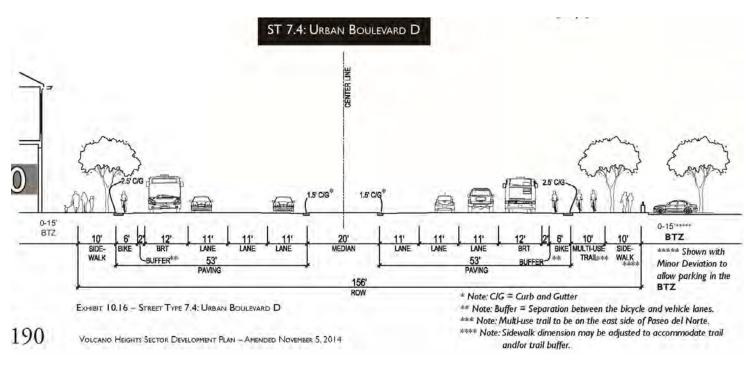


Figure 17: VHSDP ST7.4 Urban Boulevard D (Paseo del Norte)



## City of Albuquerque ROUE Paseo del Norte and Unser Boulevard

#### Proposed Alternative Roadway Sections

The proposed alternative roadway sections include No-Build, Interim-Build and Full-Build alternatives. The Interim-Build Alternative is included to achieve the needs of the corridors (pedestrians, cyclists, transit riders and motorists), and take into account the funding restraints, as well as the desire of the City to allow for completion of each corridor with development.

#### No-Build Alternatives

#### Paseo del Norte

The No-Build Alternative for Paseo del Norte will be considered through this study and evaluation. This alternative assumes that Paseo del Norte will remain in its existing configuration. Improvements would be limited to routine maintenance. See Existing Typical Sections - Figures 3, 4, 5, and 6.

#### Unser Boulevard

The No-Build Alternative for Unser Boulevard will be considered through this study and evaluation. This alternative assumes that Unser Boulevard will remain in its existing configuration. Improvements would be limited to routine maintenance. See Existing Typical Sections - Figures 8, 9, 10, and 11.



#### Full-Build Alternatives

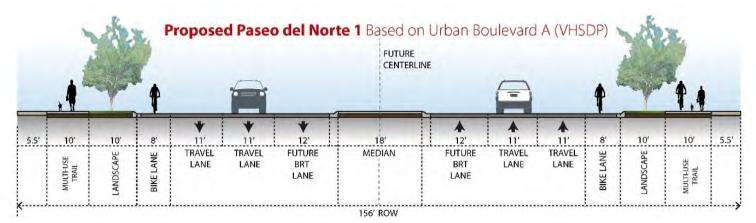
#### Paseo del Norte

#### Paseo del Norte Full-Build 1 (Based on ST7.1 – Urban Boulevard A)

The Paseo del Norte Full-Build 1 would entail constructing two 11-ft travel lanes with one 12-ft future BRT lane in each direction on Paseo del Norte between Calle Plata and Calle Norteña. The driving lanes would be separated by an 18-ft wide raised median. An 8-ft on-street bicycle lane would be provided in each direction in addition to the driving lanes. The roadway would have curb and gutter on both sides, and a 10-ft multi-use trail on each side. See Figure 18.

The changes included in the Paseo del Norte Full-Build 1 from the Street Standard section include the following:

- The 58-ft wide raised median that was reserved for median, curb and gutter, and/or future BRT is now a 42-ft wide section that includes a 12-ft wide future BRT lane in each direction and an 18-ft wide raised median.
- The 7-ft wide bicycle lane is now an 8-ft wide bicycle lane.



#### Calle Plata to Calle Norteña

Figure 18: Paseo del Norte Alternative 1 (Based on ST7.1 – Urban Boulevard A)

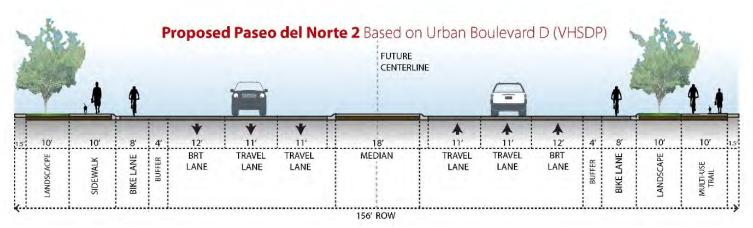
#### Paseo del Norte Full-Build 2 (Based on ST7.4 – Urban Boulevard D)

The Paseo del Norte Full-Build 2 would entail constructing two 11-ft travel lanes with one 12-ft BRT lane in each direction on Paseo del Norte between Rainbow Boulevard and Calle Plata. The driving lanes would be separated by an 18-ft wide raised median. An 8-ft on-street bicycle lane with a 4-ft wide buffer would be provided in each direction in addition to the driving lanes. The roadway would have curb and gutter on both sides, and a 10-ft multi-use trail on each side. See **Figure 19**.

The changes included in the Paseo del Norte Full-Build 2 from the Street Standard section include the following:


- The section included three 11-ft travel lanes along with the 12-ft BRT lane each direction for an 8lane section. One travel lane was deleted in each direction for a 6-lane section.
- The 6-ft bicycle lane with a 2-ft wide buffer are now an 8-ft wide bicycle lane with a 4-ft wide buffer.











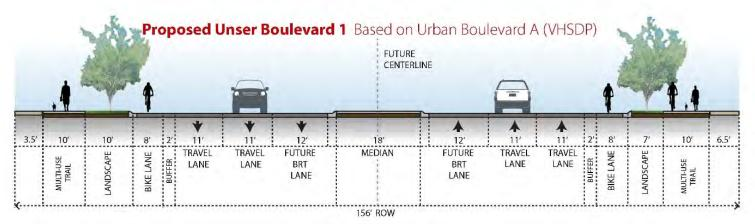
#### Unser Boulevard

#### Unser Boulevard Full-Build 1 (Based on ST7.1 – Urban Boulevard A)

The Unser Boulevard Full-Build 1 would entail constructing two 11-ft travel lanes with one 12-ft future BRT lane in each direction on Unser Boulevard between Kimmick Drive and Loop Road (approximately 650-ft north of Avenida de Jaimito). See **Figure 15** for the location of the future Loop Road. The driving lanes would be separated by an 18-ft wide raised median. An 8-ft on-street bicycle lane with a 2-ft wide buffer would be provided in each direction in addition to the driving lanes. The roadway would have curb and gutter on both sides, and a 10-ft multi-use trail on each side. See **Figure 20**.

The changes included in the Unser Boulevard Full-Build 1 from the Street Standard section include the following:

- The 58-ft wide raised median that was reserved for median, curb and gutter, and/or future BRT is now a 42-ft wide section that includes a 12-ft wide future BRT lane in each direction and an 18-ft wide raised median.
- The 7-ft wide bicycle lane is now an 8-ft wide bicycle lane with a 2-ft wide buffer.



#### Kimmick Drive to Loop Road

Figure 20: Unser Boulevard Alternative 1 (Based on ST7.1 – Urban Boulevard A)

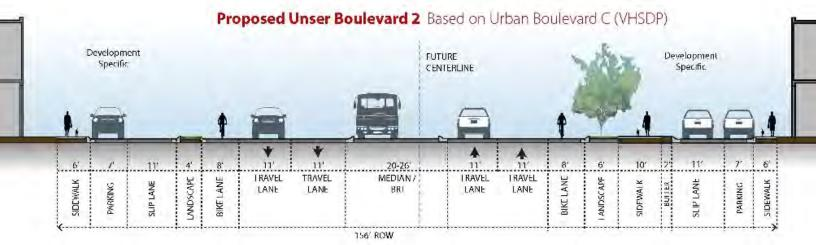
#### Unser Boulevard Full-Build 2 (Based on ST7.3 – Urban Boulevard C)

The Unser Boulevard Full-Build 2 would entail constructing two 11-ft travel lanes in each direction, with a 20-ft to 26-ft wide median / BRT on Unser Boulevard between Loop Road (approximately 650-ft north of Avenida de Jaimito to Big Rock Drive/Cold Creek Avenue. See **Figure 15** for the location of the future Loop Road. An 8-ft on-street bicycle lane would be provided in each direction in addition to the driving lanes. The roadway would have curb and gutter on both sides. On the west side of Unser Boulevard, the section would entail a 6-ft sidewalk, 7-ft parallel parking lane, and an 11-ft slip lane separated from the roadway by a 4-ft landscape buffer. On the east side of Unser Boulevard, the section would entail a 6-ft sidewalk, 7-ft parallel parking lane separated from the roadway by a 18-ft buffer that includes a 10-ft sidewalk. See **Figure 21**.

The changes included in the Unser Boulevard Full-Build 2 from the Street Standard section include the following:



- The section included a 26-ft median / BRT. It has been modified to range from 20-ft wide to 26ft wide to coincide with the existing medians. The existing median between Avenida de Jaimito and just north of Loop Road is 20-ft wide. The remainder of Unser Boulevard, just north of Loop Road to Big Rock Drive/Cold Creek Avenue, would be 26-ft wide.
- The 6-ft bicycle lane is now an 8-ft wide bicycle lane.





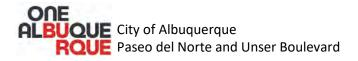
#### Unser Boulevard Full-Build 3 (Based on ST7.1 – Urban Boulevard A)

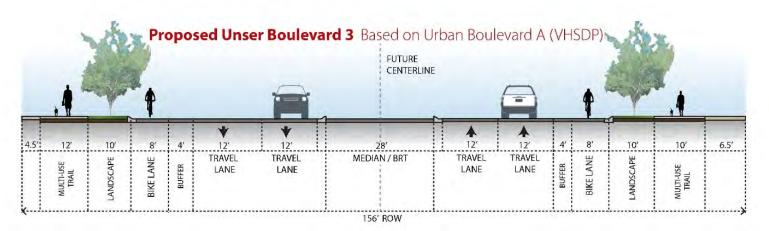
The Unser Boulevard Full-Build 3 would entail constructing two 12-ft travel lanes in each direction, with a 28-ft wide median / BRT on Unser Boulevard, between Big Rock Drive/Cold Creek Avenue and Paradise Boulevard. An 8-ft on-street bicycle lane with a 4-ft wide buffer would be provided in each direction in addition to the driving lanes. The roadway would have curb and gutter on both sides, and a 10-ft to 12-ft multi-use trail on each side. See Figure 22.

The changes included in the Unser Boulevard Full-Build 3 from the Street Standard section include the following:

- The 58-ft wide raised median that was reserved for median, curb and gutter, and/or future BRT is now a 28-ft wide median / BRT. This is more similar to Unser Boulevard Alternative 2.
- The 7-ft wide bicycle lane is now an 8-ft wide bicycle lane with a 4-ft wide buffer.







Big Rock Drive/Cold Creek Avenue to Paradise Boulevard Figure 22: Unser Boulevard Alternative 3 (Based on ST7.1 – Urban Boulevard A)



#### Interim-Build Alternatives

#### Paseo del Norte Interim-Build 1A

The Paseo del Norte Interim-Build 1A is based on Paseo del Norte Full-Build 1 and would entail using the existing roadway infrastructure to provide two 12-ft travel lanes in each direction on Paseo del Norte between Avenida de Jaimito and Calle Norteña. A 10-ft multi-use trail would be provided on at least one side of the section (shown on the south side of the section for display). See Figure 23.

- Continue to use the existing pavement width with four-driving lanes, and the existing ROW (100ft wide).
- Construct a multi-use trail(s) to provide multi-modal infrastructure.
- Additional ROW would need to be secured between Avenida de Jaimito to just east of Calle Plata.

#### Paseo del Norte Interim-Build 2A


The Paseo del Norte Interim-Build 2A is based on Paseo del Norte Full-Build 2 and would entail using the existing roadway infrastructure plus new construction to provide two 12-ft travel lanes and an 8-ft bicycle lane with a 4-ft buffer in each direction on Paseo del Norte between Rainbow Boulevard and Universe Boulevard. A 10-ft multi-use trail would be provided on at least one side of the section. The existing multi-use trail on the north side could remain in place. See Figure 25.

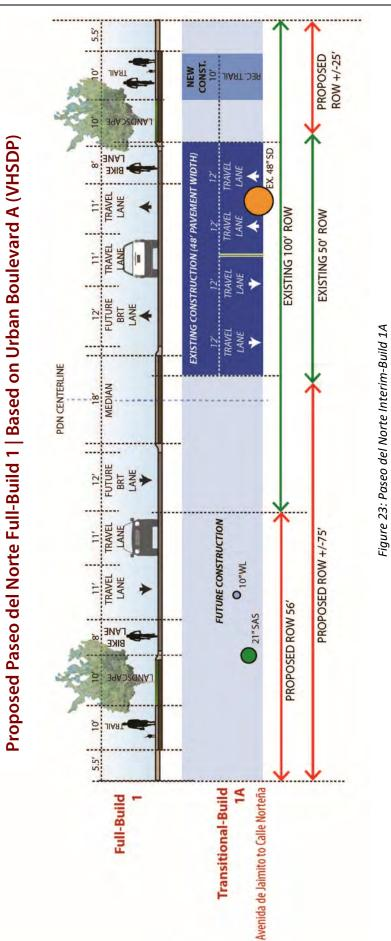
- Continue to use the existing multi-use trail and landscape buffers on the north side.
- Continue to use the existing two westbound travel lanes (24-ft). This asphalt would be widened and a curb and gutter constructed to include the two travel lanes and an 8-ft bicycle lane with a 4-ft buffer. The existing section does not have a curb and gutter between the westbound driving lane and multi-use trail.
- Construct the two 12-ft eastbound travel lanes along with an 8-ft bicycle lane and 4-ft buffer.

#### Paseo del Norte Interim-Build 2B


The Paseo del Norte Interim-Build 2B is based on Paseo del Norte Full-Build 2 and would entail using the existing roadway infrastructure to provide two 11-ft travel lanes and an 8-ft bicycle lane in each direction on Paseo del Norte between Universe Boulevard and Avenida de Jaimito. A 10-ft multi-use trail would be provided on at least one side of the section (shown on the south side of the section for display). See Figure 24.

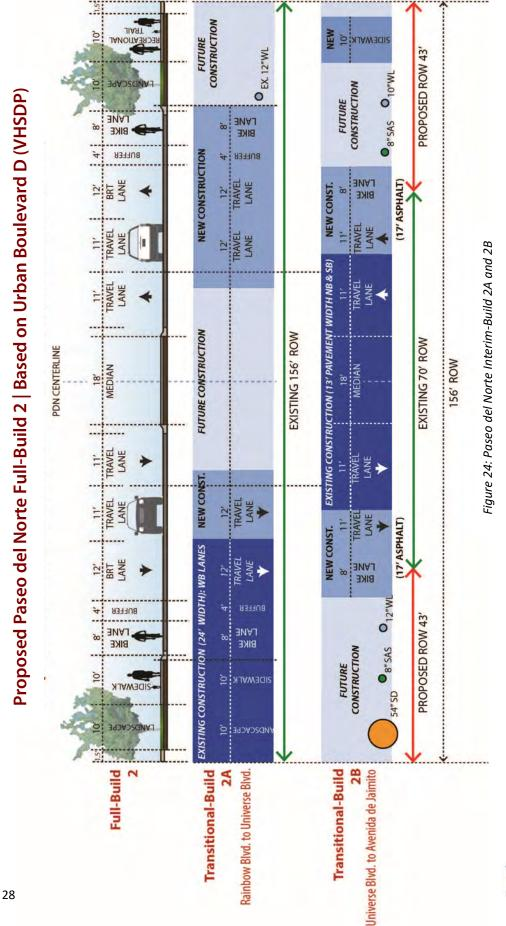
- Continue to use the existing median and pavement (currently one travel lane each direction). Widen the roadway section to include two travel lanes and an 8-ft bicycle lane each direction.
- Construct a trail/walkway along the south side to provide multi-modal infrastructure.
- Additional ROW would need to be secured between Universe and Avenida de Jaimito.













## City of Albuquerque ROUE Paseo del Norte and Unser Boulevard

#### Unser Boulevard Interim-Build 1A

The Unser Boulevard Interim-Build 1A is based on Unser Boulevard Full-Build 1 and would entail using the existing roadway infrastructure plus new construction to provide two 11-ft travel lanes in each direction on Unser Boulevard between Kimmick Drive and Avenida de Jaimito. A 10-ft multi-use trail would be provided on the east side of the section. See **Figure 25**.

- Continue to use the existing curb and gutter (east side of section) and pavement (34-ft wide). Widen the roadway section to include two travel lanes each direction.
- Construct a multi-use trail along the east side to provide multi-modal infrastructure.

#### Unser Boulevard Interim-Build 1B

The Unser Boulevard Interim-Build 1B is based on Unser Boulevard Full-Build 2 and would entail using the existing roadway infrastructure plus new construction to provide two 11-ft travel lanes and 8-ft bicycle lane in each direction on Unser Boulevard between Avenida de Jaimito to Loop Road. See Figure 14 for the location of the future Loop Road. A 10-ft multi-use trail would be provided on the east side of the section. See Figure 25.

- Continue to use the existing median and pavement (currently one travel lane in each direction). Widen the roadway section to include two travel lanes and an 8-ft bicycle lane in each direction.
- Construct a multi-use trail along the east side to provide multi-modal infrastructure.

#### Unser Boulevard Interim-Build 2A

The Unser Boulevard Interim-Build 2A is based on Unser Boulevard Full-Build 2 and would entail constructing two 11-ft travel lanes and an 8-ft bicycle lane in each direction on Unser Boulevard between Paseo del Norte and Big Rock Drive/Cold Creek Avenue. A 10-ft multi-use trail would be provided on the east side of the section. See Figure 26.

- New construction of two travel lanes in each direction and an 8-ft bicycle lanes each direction. The existing 28-ft of roadway would likely become the median/BRT.
- Construct a multi-use trail along the east side to provide multi-modal infrastructure.
- Additional ROW would need to be secured between Paseo del Norte and Big Rock Drive/Cold Creek Avenue. Current width is 78-ft.

#### Unser Boulevard Interim-Build 2B

The Unser Boulevard Interim-Build 2B is based on Unser Boulevard Full-Build 2 and would entail using the existing roadway infrastructure plus new construction to provide two 11-ft travel lanes and an 8-ft bicycle lane in each direction on Unser Boulevard between Loop Road and Paseo del Norte. See Figure 14 for the location of the future Loop Road. A 10-ft multi-use trail would be provided on the east side of the section. See Figure 26.

- Continue to use the existing median and pavement (currently one travel lane each direction). Widen the roadway section to include two travel lanes and an 8-ft bicycle lane each direction.
- Construct a multi-use trail along the east side to provide multi-modal infrastructure.

#### Unser Boulevard Interim-Build 3A

The Unser Boulevard Interim-Build 3A is based on Unser Boulevard Full-Build 3 and would entail using the existing roadway infrastructure plus new construction to provide two 12-ft travel lanes and an 8-ft bicycle



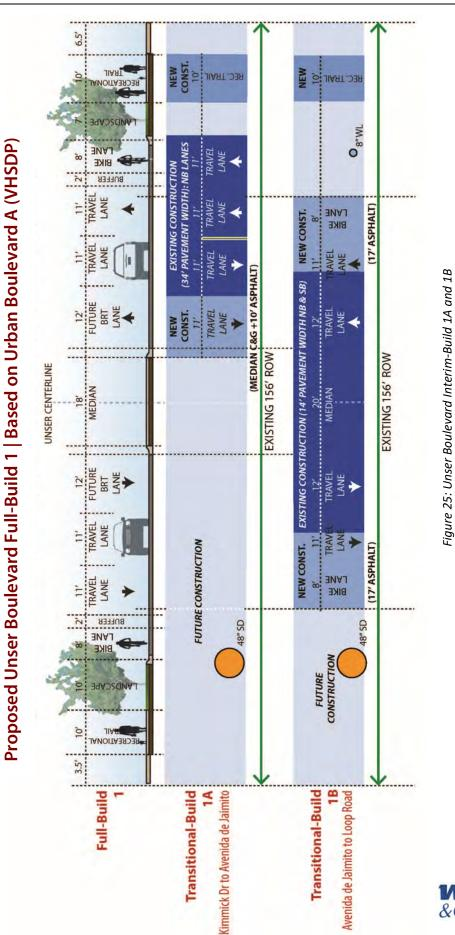
lane with a 4-ft buffer in each direction on Unser Boulevard between Big Rock Drive/Cold Creek Avenue and 1500-ft south of Paradise Boulevard. The existing 6-ft sidewalk on the east side could remain in place or it could be replaced by the future multi-use trail. See **Figure 27**.

- Continue to use the existing sidewalk and landscape buffers on the east side.
- Continue to use the existing northbound lanes. This would become the northbound travel and bicycle lanes. Widen the roadway section to include two travel lanes and an 8-ft bicycle lane with a 4-ft buffer in each direction.

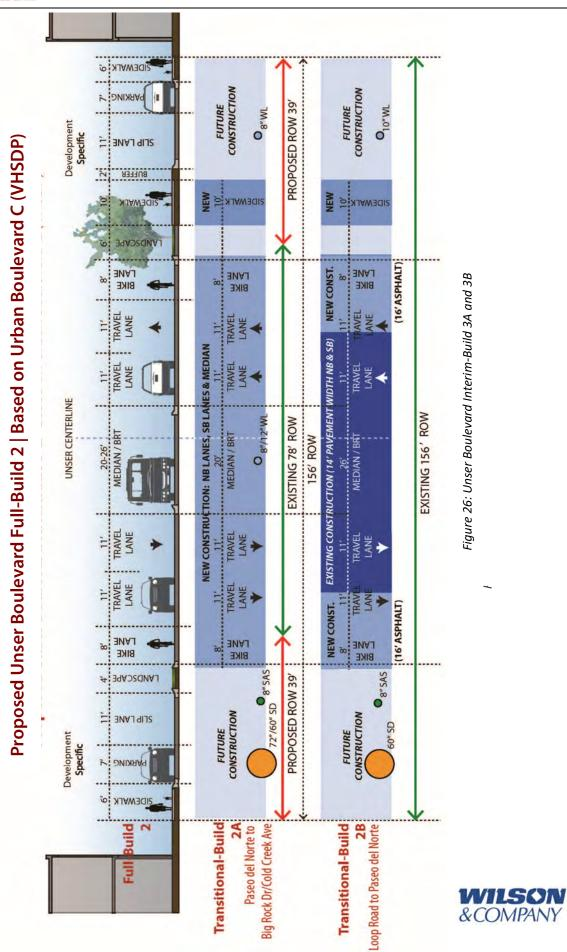
#### Unser Boulevard Interim-Build 3B

The Unser Interim-Build 3B is based on Unser Boulevard Full-Build 3 and would entail constructing two 12-ft travel lanes and an 8-ft bicycle lane with a 4-ft buffer in each direction on Unser Boulevard between 1500-ft south of Paradise Boulevard and Paradise Boulevard. A 10-ft trail/walkway would be provided on the east side of the section. See Figure 27.

- New construction of two travel lanes and 8-ft bicycle lane with 4-ft buffer in each direction. The existing 28-ft of roadway would likely become the median/BRT.
- Construct a trail/walkway along the east side to provide multi-modal infrastructure.



WILSON & COMPANY




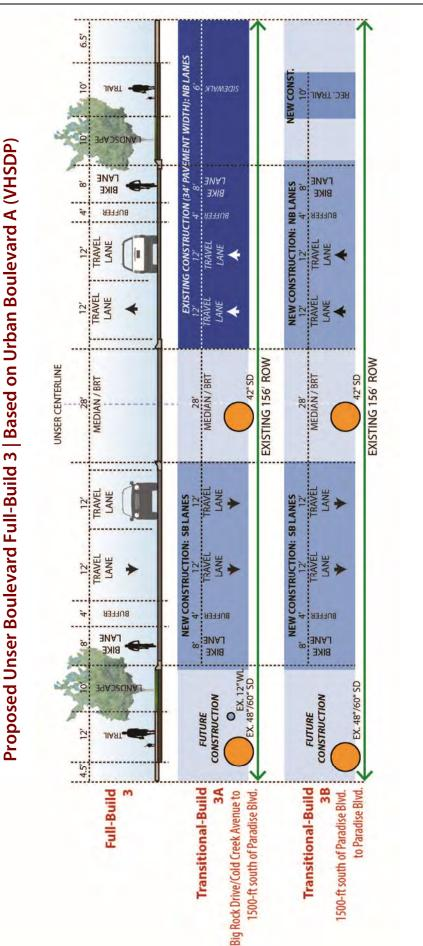



Figure 27: Unser Boulevard Interim-Build 3A and 3B



WILSON & COMPANY



## Intersection Geometry

This planning level study does not include individual intersection Level of Service analyses, but based on field observations each signalized intersection could be enhanced. The widening of Paseo del Norte and Unser Boulevard to four lanes, as well as longer/additional left turn lanes and right turn lanes will likely reduce delay and bring the intersections to an appropriate Level of Service.



## Analysis of Proposed Alternatives

## Evaluation Criteria

The evaluation of alternatives is based on the following criteria:

- Traffic Operations: Capacity/LOS
- Safety
- Complete Streets (Multi-Modal Benefits)
- Plan Compliance
- Supports Future Development

- Environmental Considerations
- Right of Way (ROW)
- Costs (Construction and Right of Way)
- Utilities

## Traffic Operations: Capacity/LOS

As described in the Traffic Analysis sections of this study, each roadway currently includes segments operating at an estimated LOS F with the 2017 AWDT volumes.

- Paseo del Norte, as a two-lane roadway east of Unser Boulevard, is operating at an estimated LOS F with 2017 AWDT volumes.
- Unser Boulevard, north of Paseo del Norte, is operating at an estimated LOS F with 2017 AWDT volumes.

## No-Build Alternatives

Under this No-Build scenario with the caveats described previously with regard to the traffic volumes shown, all segments of Paseo del Norte operate at an unacceptable LOS F in 2040.

Under this No-Build scenario with the caveats described previously and noting that the volumes on Unser Boulevard go down, all segments of Unser Boulevard appear to operate at an acceptable LOS D in 2040, though Segments 1 and 2 are near volumes for LOS E (15,540, after +5% adjustment).

#### Full-Build Alternatives

The Build LOS describes how the roadway would operate in the future with Full-Build improvements that include four driving lanes (two driving lanes in each direction), exclusive left turn and right turn lanes, and raised medians.


In 2040, with a posted speed limit of 35 mph, Paseo del Norte east of Kimmick Drive is anticipated to operate at an estimated LOS E, but is close to the threshold for LOS D. The remaining segments of Paseo del Norte are anticipated to operate at an acceptable LOS D. Unser Boulevard is anticipated to operate at an estimated LOS C in 2040. If transit is present within the study area in 2040, the volumes may decrease, which would improve the LOS.

In 2040, with a posted speed limit of 40 mph, both the Paseo del Norte and Unser Boulevard corridors are anticipated to operate at LOS C.

#### Interim-Build Alternatives

The Interim-Build alternatives are similar to the Full-Build alternatives in that the improvements would include four driving lanes (two driving lanes in each direction), exclusive left turn and right turn lanes, and raised medians. The LOS would be the same as described above in the full-build.





## Safety

A crash analysis was not part of the scope of this study. The Full-Build and Interim-Build Alternatives include design-related techniques that have historically reduced the total crashes.

### No-Build Alternatives

There would be no change to the roadway characteristics that may affect safety.

### Full-Build Alternatives

With the addition of design-related techniques identified in the Full-Build alternatives each roadway may see a reduction in total crashes (ITE Traffic Engineering Handbook, 6<sup>th</sup> Edition).

- Add nontraversable median 35% reduction in total crashes
- Add right turn bay 20% reduction in total crashes
- Add left turn bay 25-50% reduction in crashes on 4-lane roads

## Interim-Build Alternatives

With the addition of design-related techniques identified in the Interim-Build alternatives each roadway may see a reduction in total crashes (ITE Traffic Engineering Handbook, 6<sup>th</sup> Edition).

- Add nontraversable median 35% reduction in total crashes
- Add right turn bay 20% reduction in total crashes
- Add left turn bay 25-50% reduction in crashes on 4-lane roads

## Complete Streets (Multi-Modal Benefits)

The Complete Streets Ordinance was adopted in February 2015 and requires streets that are designed and built to efficiently serve all users, including pedestrians, cyclists, transit riders and motorists.

#### No-Build Alternatives

A majority of the roadways do not currently include any multi-modal infrastructure, with the exception of a short section of multi-use trail on Paseo del Norte (Rainbow Boulevard to Universe Boulevard) and sidewalk on Unser Boulevard (along the Boulders Residential Development). There would be no change to the roadway characteristics that benefit Complete Streets.

#### Full-Build Alternatives

The full-build alternatives include multi-modal infrastructure that would serve all users, including BRT infrastructure, bicycle lanes, sidewalk, and multi-use trails.

#### Interim-Build Alternatives

The Interim-Build alternatives include multi-modal infrastructure but not to the degree of the Full-Build alternatives. The Interim-Build alternatives include:

- Multi-use trail, on at least one side of the roadway\*
- Bicycle lanes, except on Paseo del Norte between Avenida de Jaimito to Calle Norteña, and Unser Boulevard between Kimmick Drive to Avenida de Jaimito
- Transit infrastructure (BRT) is not included but transit stops could be included as part of the Interim-build alternatives



# City of Albuquerque ROUE Paseo del Norte and Unser Boulevard

\*During the working sessions with the City of Albuquerque, the inclusion of a second paved multi-use trail was considered so that both sides of the roadway will have access to the multi-modal infrastructure. Because of the varying locations that the second multi-use trail, the final location of the second multi-use trail will be refined as the design of the improvements commences. At this time, the construction costs for the second multi-use trail are included in the cost estimates.

## Plan Compliance

The full-build and Interim-build alternatives are based on the pertinent plans (See Appendix C), with the Interim-build alternatives achieving the needs of the corridors (pedestrians, cyclists, transit riders and motorists), and taking into account the funding restraints, as well as the desire of the City to allow for completion of each corridor with development.

## No-Build Alternatives

There would be no change to the roadway characteristics that may bring them into compliance with the pertinent plans.

## Full-Build Alternatives

The Full-Build alternatives would comply with the appropriate plans.

## Interim-Build Alternatives

The Interim-Build alternatives would provide infrastructure that complies with the appropriate plans.

## Supports Future Development

## No-Build Alternatives

The No-Build alternatives would not preclude future development.

## Full-Build Alternatives

The Full-Build alternatives would support future development.

## Interim-Build Alternatives

The Interim-Build alternatives would support future development.

## Environmental Considerations


Environmental conditions should be reviewed further for either the Full-Build or Interim-Build alternatives as compared to the No-Build alternative as the preliminary engineering and final design proceeds.

## Utilities

According to the Volcano Heights Sector Development Plan – Infrastructure Needs Assessment Report, dated January 2018, prepared by Wilson & Company for the City of Albuquerque; proposed water, sanitary sewer, and storm drain infrastructure have been identified for the Paseo del Norte and Unser Boulevard corridors.

- Paseo del Norte includes 10" and 12" water lines, 8" sanitary sewer branch lines and 21" sanitary sewer interceptor line, and 48" to 54" storm drain lines.
- Unser Boulevard includes 8" to 12" water lines and PRV, 8" sanitary sewer branch lines, and 48" to 72" storm drain lines.





#### **No-Build Alternatives**

The No-Build alternative does not include any utility infrastructure.

#### Full-Build Alternatives

The Full-Build alternatives include the proposed water, sanitary sewer and storm drain utility infrastructure.

#### Interim-Build Alternatives

The Interim-Build alternatives include the proposed water, sanitary sewer and storm drain utility infrastructure.

## Right of Way (ROW)

The proposed right of way width for Paseo del Norte needed for the full-build alternatives and the Interimbuild alternatives includes a total width of 156-ft. In a majority of the corridor the right of way acquired ranges from 50-ft to 100-ft. The only segment of Paseo del Norte in which the full width has previously been acquired is between Rainbow Boulevard and Universe Boulevard.

The proposed right of way width for Unser Boulevard needed for the full-build alternatives and the Interim-build alternatives includes a total width of 156-ft. In approximately two-thirds of the corridor the full 156-ft of right of way has previously been acquired. The segment of Unser Boulevard between Paseo del Norte and Big Rock Drive/Cold Creek Avenue only includes an existing right of way width of 78-ft.

During working sessions with the City of Albuquerque, the consensus was that right of way acquisition should include the remaining width to obtain the 156-ft of right of way. Because each roadway is elevated, the constructability would be affected if only a portion of the remaining right of way was acquired. The need for slope easements is highly likely, and their cost is near the cost for acquisition.

#### **No-Build Alternatives**

The No-Build alternatives would not require any additional right of way.


#### Full-Build Alternatives

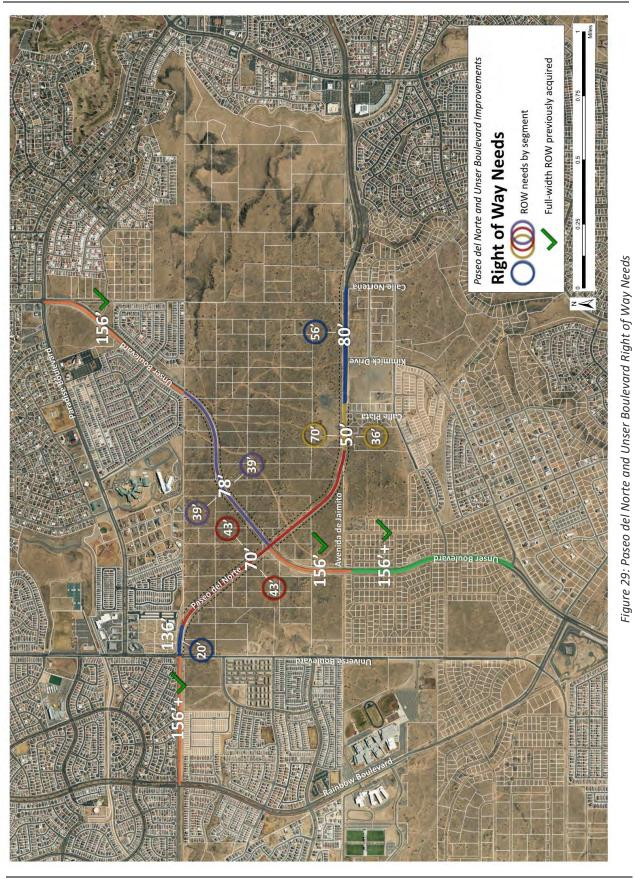
The Full-Build alternatives would require the right of way acquisition. See Figure 28.

#### Interim-Build Alternatives

The Interim-Build alternatives would require the right of way acquisition. See Figure 28.









## Costs (Construction and Right of Way)

**Table 6, Table 7,** and **Table 8**, summarize the cost estimates for the Full-Build and Interim-Build alternatives considered. The cost estimates were developed conceptual/planning level estimating techniques. Water, sanitary sewer, and drainage utility infrastructure, as per the *Volcano Heights Sector Development Plan – Infrastructure Needs Assessment Report*, are included. Costs could change substantially depending on the rock excavation required for the installation of underground infrastructure. Cost savings could be realized from recommendations made from the Value Engineering efforts that may be carried out in the Design phase of the project.

Alternative	Cost (\$) / mile	Miles	Total Cost
Paseo del Norte			
Full-Build			
PDN Alternative 1	\$14,000,000.00	0.5075	\$7,106,060.61
PDN Alternative 2	\$14,000,000.00	1.7272	\$24,181,818.18
	Subtotal Cost Paseo del Nort		\$31,287,878.79
	30% Ca	ontingency	\$40,674,242.42
	Total Cost Paseo del Nort	\$41,000,000.00	
Unser Boulevard			
Full-Build			
Unser Alternative 1	\$14,000,000.00	0.8143	\$11,401,515.15
Unser Alternative 2	\$14,000,000.00	0.9280	\$12,992,424.24
Unser Alternative 3	\$14,000,000.00	0.6818	\$9,545,454.55
	Subtotal Cost Unser Boulevar	\$33,939,393.94	
	30% Ca	\$44,121,212.12	
	Total Cost Unser Boulevar	\$44,500,000.00	

Table 6: Full-Build Conceptual Cost Estimate



Table 7: Interim-Build Conceptual Cost Estimate

Alternative	Cost (\$) / mile	Total Cost	
Paseo del Norte			
Interim-Build			
PDN Alternative 1A	\$2,500,000.00	0.6628	\$1,657,196.97
PDN Alternative 2A	\$8,000,000.00	0.5303	\$4,242,424.24
PDN Alternative 2B	\$8,000,000.00	1.0416	\$8,333,333.33
	Sul	ototal Cost	
		erim-Build	\$14,232,954.55
	Paseo del Nort		
	30% Co	ontingency	\$18,502,840.91
		Total Cost	¢40,000,000,00
	Int Paseo del Nort	erim-Build	\$19,000,000.00
	Puseo del Nor	le corridor	
Unser Boulevard			
Interim-Build			
Unser Alternative 1A	\$4,000,000.00	0.6818	\$2,727,272.73
Unser Alternative 1B	\$8,000,000.00	0.1136	\$909,090.91
Unser Alternative 2A	\$14,000,000.00	0.7196	\$10,075,757.58
Unser Alternative 2B	\$8,000,000.00	0.2272	\$1,818,181.82
Unser Alternative 3A	\$6,000,000.00	0.3787	\$2,272,727.27
Unser Alternative 3B	\$14,000,000.00	0.3030	\$4,242,424.24
		ototal Cost	\$22,045,454.55
		erim-Build	<i>+,,</i>
	Unser Boulevar		
	30% Co	\$28,659,090.91	
		\$29,000,000.00	
	Int		
	Unser Boulevar	rd Corridor	



Alternative	Width (ft)	Length (ft)	Area (sf)	Cost (\$) per sf	Amount
Paseo del Norte					
Interim-Build					
Paseo del Norte Interim-Build 1A	75	3,500	262,500	\$3.94	\$1,034,250.00
Paseo del Norte Interim-Build 2B	86	5,500	473,000	\$3.94	\$1,863,620.00
Unser Boulevard					
Interim-Build					
Unser Boulevard Interim-Build 2A	78	3,800	296,400	\$3.94	\$1,167,816.00

Table 8: Right of Way Acquisition Conceptual Cost Estimate

These costs are based on previous transactions in the area, including condemnations. These costs do not include title costs, legal fees, etc. and are to be used for estimating purposes only.



## Summary and Recommendations

Capacity improvements are needed to better accommodate current volumes. Paseo del Norte and Unser Boulevard within the project area currently operate at LOS D or LOS F, depending on the segment. LOS D represents significant congestion, though with steady traffic flow, while LOS F represents the highest level of congestion, with the worst comfort for motorists and worst traffic flow.

The 2040 MRCOG model shows that a four-lane section would provide for an acceptable LOS C on both Paseo del Norte and Unser Boulevard, with a speed limit of 40 mph.

Based on the analysis of the proposed alternatives,

- The No-Build Alternative does not provide improvements to the existing corridor and does not address the needs identified within the corridor, both in the near and longer term.
- The Full-Build Alternatives are based on the preferred cross-sections determined during community planning efforts for the areas surrounding the intersection of Paseo del Norte and Unser Boulevard. These planning efforts defined the vision for future development for the adjacent areas. The preferred cross sections are the roadway designs intended to support the high-intensity development envisioned for the area in the longer term. These full-build sections would accommodate the volumes predicted by the 2040 MRCOG model, but would also include additional infrastructure such as lanes for high-frequency transit, bicycle-pedestrian amenities, and landscaping that would be more appropriate for the eventual higher activity development planned for the area.
- The Interim-Build Alternatives would meet current traffic needs as well as the estimated 2040 Daily Volume from the MRCOG Travel Demand Model. They provide the first step to achieve the needs of the corridors (pedestrians, cyclists, transit riders and motorists), and take into account the funding restraints, as well as the desire of the City to allow for completion of each corridor with development.

## Available Funding

Funding sources have been identified to begin the right of way acquisition and preliminary design.


- Paseo del Norte has available a total of \$3.1 million of Capital Outlay (non-federal) funding.
- Unser Boulevard has \$7 million in federal funding programmed for 2024, and this would likely require the Unser Boulevard corridor to follow the federal process for the design and implementation of the improvements.

## Recommendations

Based on the analysis and available funding, project recommendations include:

- Implementation of Interim-Build 1A, 2A, and 2B for the improvements to Paseo del Norte, along with associated improvements to the four (4) signalized intersections.
- Implementation of Interim-Build 1A, 1B, 2A, 2B, 3A, and 3B for the improvements to Unser Boulevard, along with associated improvements to the two (2) signalized intersections and one full access intersection.





#### Implementation Plan

The implementation of the improvements for each corridor should begin with the acquisition of the remaining right of way to achieve the 156-ft wide right of way.

#### Paseo del Norte

Because the funding available for the Paseo del Norte infrastructure is non-federal, the preliminary design would be the first step for implementing the project(s). The preliminary design would allow for a refinement of the construction costs and begin the stakeholder coordination needed with property owners, agencies, utility companies, and others.

#### Unser Boulevard

Because the funding available for the Unser Boulevard is federal, NMDOT Location Study Procedures process including the Phase IA-B Detailed Alternatives Analysis and Phase IC Environmental Documentation would be the first steps for implementing the project(s).



Appendix A – FDOT Quality/Level of Service Handbook Tables



## Generalized Annual Average Daily Volumes for Florida's **Urbanized Areas**

1	ADLE I				Urb	anized	Areas			
						11				12/18/12
	INTERK	UPIEDI	LOW FAC	ILTTES			UNINTE	RRUPTED FL	OW FACILIT	IES
	STATE SI	GNALI	ZED AR	<b>FERIAL</b> S	5			FREEWA	YS	
	Class I (40 n	nph or hig	gher posted	speed limi	t)			Core Urbar	nized	
Lanes	Median	B	С	D	É	Lanes	В	С	D	Е
2	Undivided	*	16,800	17,700	**	4	47,400	64,000	77,900	84,600
4	Divided	*	37,900	39,800	**	6	69,900	95,200	116,600	130,600
6	Divided	*	58,400	59,900	**	8	92,500	126,400	154,300	176,600
8	Divided	*	78,800	80,100	* *	10 12	115,100	159,700	194,500	222,700 268,900
(	Class II (35 n	nph or slo	-	-	iit)	12	162,400	216,700	256,600	208,900
Lanes	Median	В	C	D	E		-	Urbaniz		-
2	Undivided	*	7,300	14,800	15,600	Lanes	B	C	D	E
4	Divided	*	14,500	32,400	33,800	4	45,800	61,500	74,400	79,900
6 8	Divided Divided	*	23,300 32,000	50,000 67,300	50,900 68,100	6 8	68,100 91,500	93,000 123,500	111,800 148,700	123,300 166,800
0	Divided		52,000	07,500	00,100	10	114,800	125,500	143,700	210,300
						10	111,000	120,000	107,100	210,500
	Non-State Si				nts		F	reeway Adju	stments	
			ling state volu	imes			Auxiliary Lan		Ra	
			ated percent.) Roadways	- 10%		Pres	ent in Both Dir + $20,000$	ections	Mete + 5	-
		-	-				+ 20,000			70
	Median	& Turn I Exclusiv	L <b>ane Adju</b> e Exch		djustment	τ	J <b>NINTERR</b>	UPTED FL	OW HIGH	WAYS
Lanes	Median	Left Land			Factors	Lanes	Median	В		D E
2	Divided	Yes	Ň		+5%	2	Undivided			200 33,300
2	Undivided	No	N		-20%	4	Divided			600 72,600
Multi Multi	Undivided Undivided	Yes No	N N		-5% -25%	6	Divided	55,000 7	7,700 98,	300 108,800
_	-	_	Y		+ 5%		Uninterrunt	ted Flow Higl	hway Adiust	ments
						Lanes	Median	Exclusive lef		ustment factors
<b>One-Way Facility Adjustment</b> Multiply the corresponding two-directional					2	Divided	Yes		+5%	
			is table by 0.			Multi	Undivided	Yes		-5%
						Multi	Undivided	No		-25%
			$E MODE^{2}$		1 0			l as two-way annual nobile/truck modes		
	ultiply motorized ctional roadway l					does not	constitute a standar	d and should be use	d only for general	planning
	5		mes.)	5				cations. The table a		d should be used for iter models should
]	Paved							ntersection design, w		techniques exist. apacity Manual and
	der/Bicycle							ality of Service Ma		apae ky Manuar and
	Coverage	В	C	D	E	<sup>2</sup> Level o	f service for the bic	ycle and pedestrian	modes in this table	e is based on number
	)-49% 0-84%	*	2,900	7,600	19,700	of motor	ized vehicles, not n	umber of bicyclists	or pedestrians us in	g the facility.
	0-84% 5-100%	2,100 9,300		19,700 >19,700	>19,700	-	er hour shown are on	ly for the peak hour i	n the single direction	n of the higher traffic
0.		· · ·	,			flow.				
(Mı	PE Itiply motorized		IAN MOD		ber of	* Canno	t be achieved using	table input value de	efaults.	
	ctional roadway l	anes to dete	ermine two-wa					vel of service letter		
		volu	mes.)							e (including F) is not
Sidewa	lk Coverage	В	С	D	Е	achievab value def		no maximum vehicl	e volume threshold	l using table input
(	)-49%	*	*	2,800	9,500	value del	aano.			
	0-84%	*	1,600	8,700	15,800					
85	5-100%	3,800	10,700	17,400	>19,700					
	<b>BUS MOI</b>									
		-	ır in peak dire	ection)		Source:				
	lk Coverage	В	С	D	E		Department of Trans Planning Office	portation		
(	)-84%	> 5	≥4	$\geq$ 3	$\geq 2$			<u>g/systems/sm/los/de</u>	fault.shtm	

 $\geq 2$ 

 $\geq 1$ 

85-100%

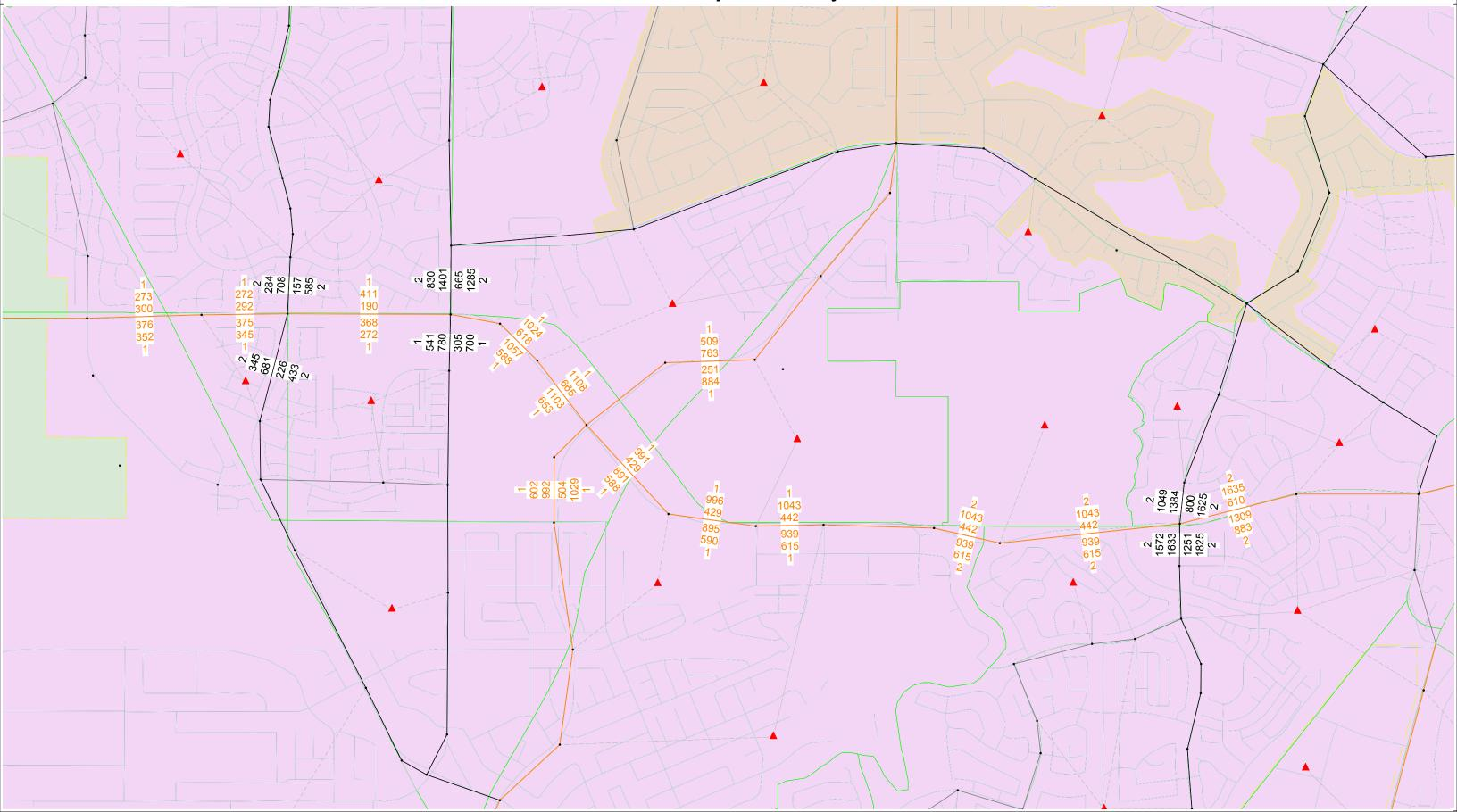
> 4

≥3

# Appendix B – MRCOG 2040 Travel Demand Model Output



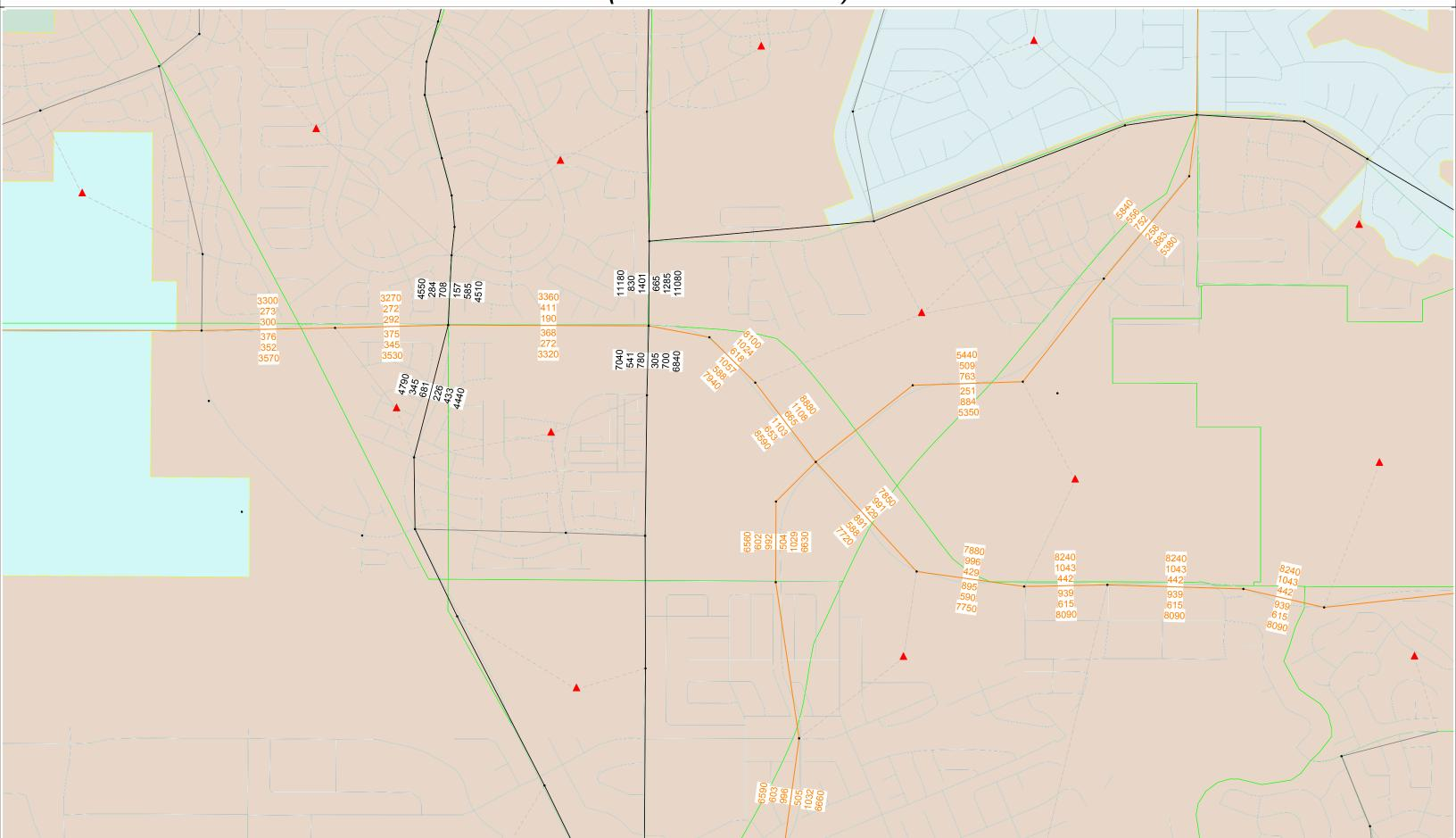
2040 MTP - 2012 Baseline Dataset AMPH, PMPH, Lanes - Directional (AM appears closest to link) Raw Model Output/Non-Adjusted



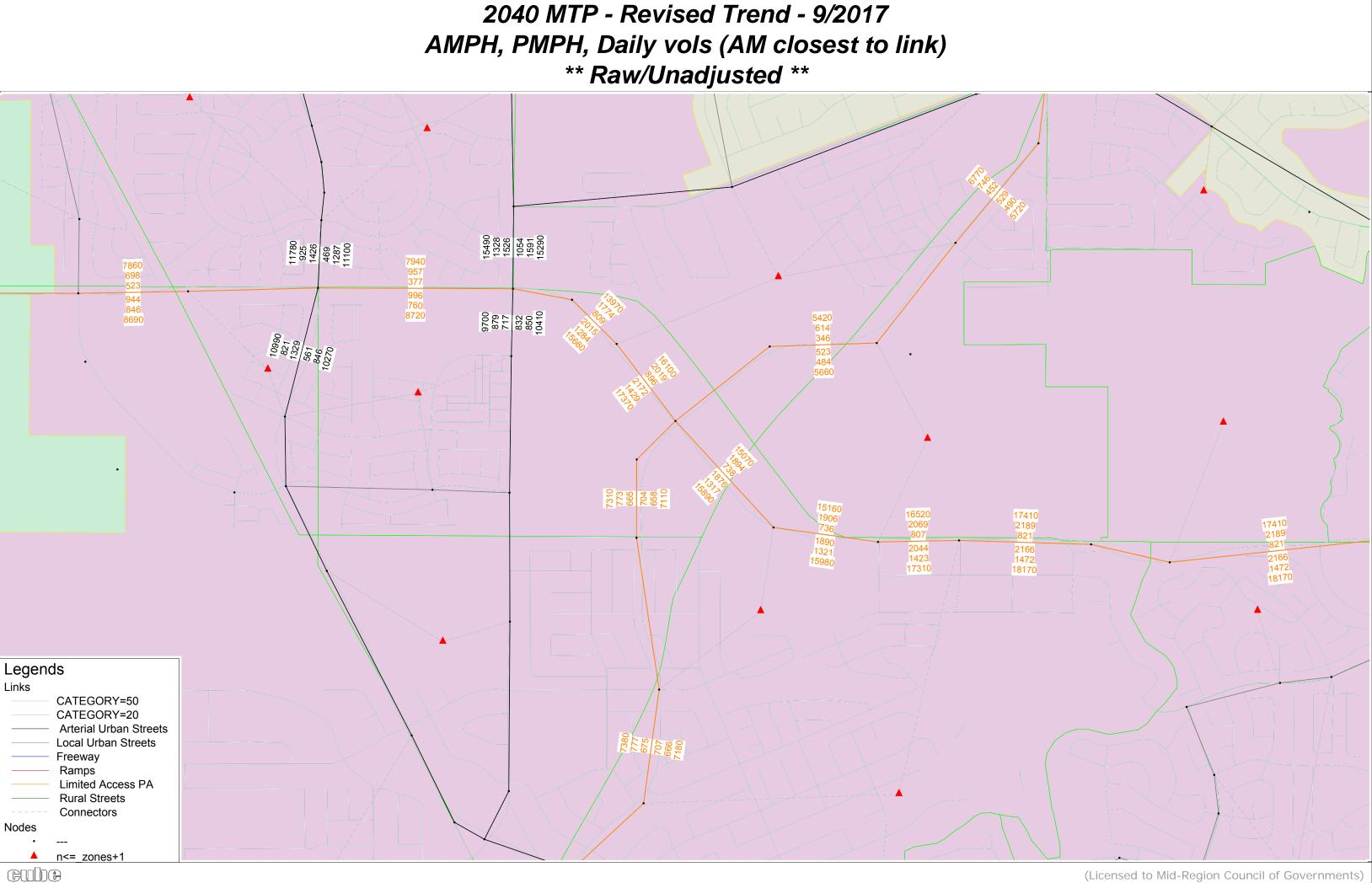
CUDB

(Licensed to Mid-Region Council of Governments)

2040 MTP - 2012 Baseline Dataset AMPH, PMPH, Daily Vols - \*Raw (AM stat closest to link)

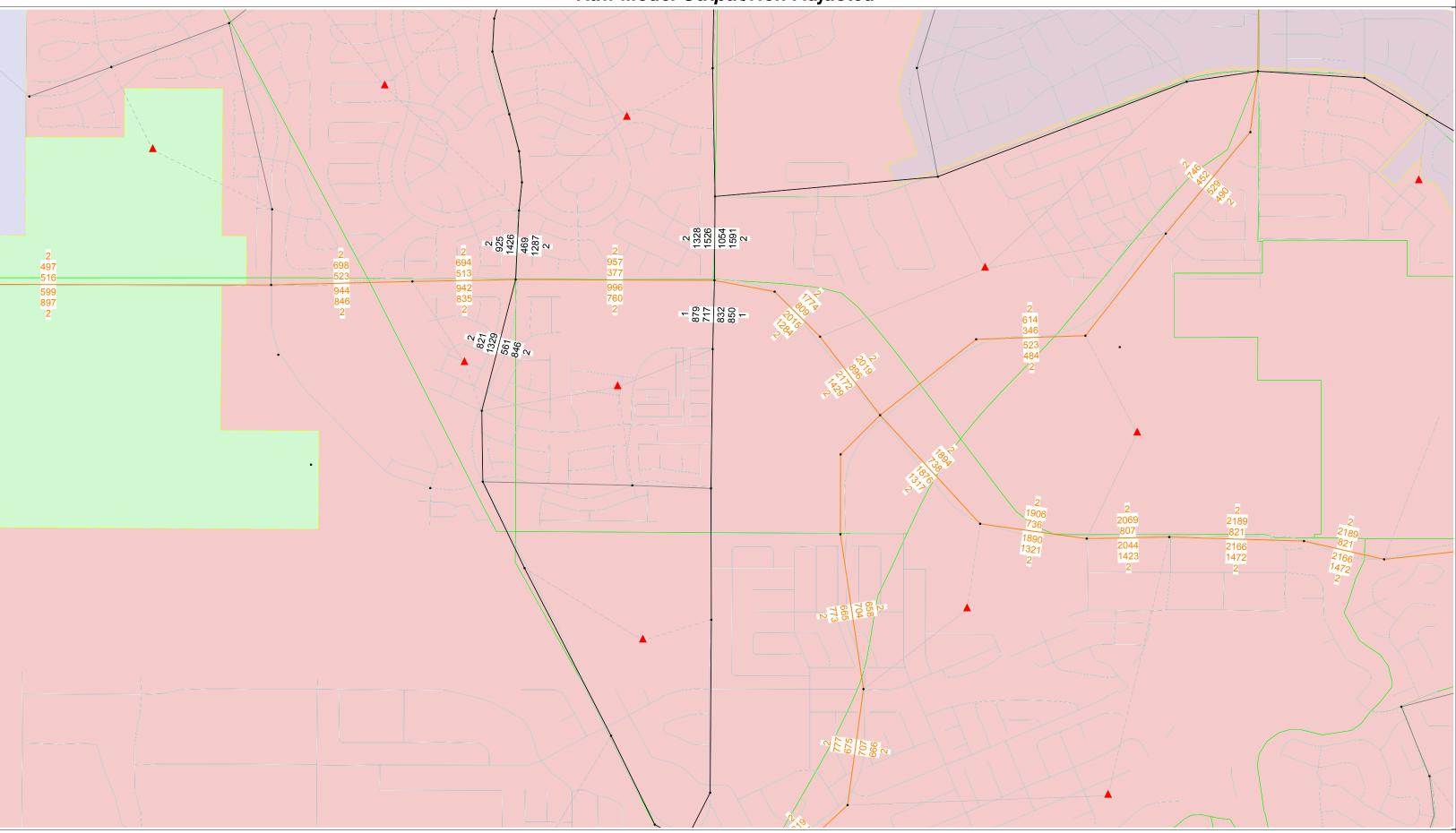


(Licensed to Mid-Region Council of Governments)



(Licensed to Mid-Region Council of Governments)

Anticipated Travel Demand; 2040 MTP Revised Trend Dataset AMPH, PMPH, MTP Lanes - Directional (AM closest to link) Raw Model Output/Non-Adjusted



CUDP

(Licensed to Mid-Region Council of Governments)

Appendix C – Pertinent Regional/Local Planning Documents



# Pertinent Regional/Local Planning Documents

The design of major roadways such as Paseo del Norte and Unser Blvd is defined by several regional and municipal planning documents, including MRCOG's MTP and the Albuquerque-Bernalillo County Comprehensive Plan. The hierarchy of relevant plans is shown in Figure 1. All documents shown (except the Integrated Development Ordinance (IDO), the City of Albuquerque's zoning and subdivision code), contain standards that would apply to Paseo del Norte and Unser Blvd within the project extents.





The Metropolitan Transportation Plan is a document created by the Mid-Region Metropolitan Planning Organization (MRMPO) that analyzes the anticipated needs of the Albuquerque region's transportation system over the next two decades and identifies the projects that should be prioritized for funding within this timeframe. The MTP includes a Long Range Roadway System (LRRS) map that shows the roadway network for the year 2040 and identifies each major road's "functional classification," or role within the network. For the year 2040, both Paseo and Unser are identified as Regional Principal Arterials, which is the facility designed to move the largest volume of traffic at the highest speeds within the roadway network.

A key supporting document for the MTP is the Long Range Transportation Systems (LRTS) Guide. The guide elaborates standards relating to the different recommendations in the various parts of the MTP, such as the LRRS, and proposed bicycle/pedestrian and transit networks. With regards to roadways, the LRTS provides guidelines for the different aspects of each roadway functional classification, including right-of-way width, number of lanes, bicycle/pedestrian standards, and designed operating speed. These standards are detailed for each roadway functional classification and for different land use contexts, ranging from highly developed to rural. The standards for a Regional Principal Arterial are detailed in Table 1, copied from the LRTS Guide.

Standards for a Community Principal Arterial might also apply. The LRTS Guide states that "regional principal arterials should only be planned along the periphery of activity centers. In the cases where a regional principal arterial bisects an activity center, the roadway should slow down and be designed and operated like a community principal arterial" (p. 54). The standards for a Community Principal Arterial are detailed in Table 2.



## Table 1 – Regional Principal Arterial Standards (MRCOG LRTS Guide)

BLE 5.4: REGIONAL PRINCI	PAL ARTERIAL			ROV	V RANGE: 106'-15		
Character Area	ACTIVITY CENTER	URBAN	SUBURBAN	RURAL	MAIN STREET		
Examples	Unser at Rio Rancho City Center	Coors & Montaño	Unser & Montaño	Sen. Dennis Chavez	N/A		
REETSIDE MINIMUMS (ONE SIDE)							
Landscape buffer	6'	6'	8'-14' paved shoul-				
Clear Sidewalk width	10'	6'	der (both sides)	See Community			
Building Shy Zone (ingress/egress)*	2'	2'	2'	and/or an 8-10' mul- ti-use trail with a 5'	Principal Arteria Main Street		
Streetside Width (for one side only)	18'	14'	14'	buffer	main Street		
EWAYS (ONE SIDE)							
Multi-Use Path	See L	ong Range Bikeway Sy	stem				
Multi-Use Path Outside Buffer	5'	5'	5'				
Multi-Use Path Inside Buffer	3'	3'	3'				
Paved Multi-Use Path Width	10'-14'	10'-14'	10'-14'	8'-14' paved shoul-			
Barrier Protected Bicycle Lane (Cycle Track)	See NACTO Urban Bike protected cycle tracks trail as long as the roa minimums above.	may be considered in li	der (both sides) and/or an 8'-10' multi-use trail with a 5' buffer from the	See Community Principal Arterial Main Street			
Bicycle Lane (widths do not include gutter pan)	Posted Speed 35 mph:	or lower: 5' bicycle land 6' bicycle lane n: 7' bicycle lane with 3	roadway				
ANSIT		and the second second					
Dedicated Bus Lane	See Long Ra	nge Transit System: Inc	lude 24' for bus rapid ti	ransit routes.	N/A		
ADWAY							
Maximum Number of Through Lanes	2-6	4-6	4-6	4-6			
Desired Operating Speed					allan to all		
Lane Width					See Community		
Outside Lane Width (heavy vehicles)	12'	12'	Principal Arteria Main Street				
Parallel Parking	ng						
Median/Center Turn Lane	6'-18'	6'-18'	6'-18'	6'-18'			

\*Include 2' if buildings, walls, or other vertical structures are planned adjacent to public ROW. Please see Building Shy Zone in Section 6.1.

55 LONG RANGE TRANSPORTATION SYSTEM GUIDELINES



#### Table 2 – Community Principal Arterial

ABLE 5.5: COMMUNITY PRIN	ICIPAL ARTERIA	L		R	DW RANGE: 96'-130
Character Area	ACTIVITY CENTER	URBAN	SUBURBAN	RURAL	MAIN STREET
Examples	Central Ave	Osuna & Jefferson	Southern Blvd	Isleta Blvd	4 <sup>th</sup> St at Guadalup Plaza
REETSIDE MINIMUMS (ONE SIDE)					
Landscape buffer	7' (tree well)	6'	8'-14' paved shoul-	6' (tree well)	
Clear Sidewalk width	10'	10°	der (both sides)	6'	
Building Shy Zone (ingress/egress)*	2'	2'	2'	and/or an 8-10' mul- ti-use trail with a 5'	
Streetside Width (for one side only)	19'	18'	14'	buffer	12′
KEWAYS (ONE SIDE)					
Multi-Use Path	See	Long Range Bikeway Sys	tem		
Multi-Use Path Outside Buffer	N/A	5'	5'		
Multi-Use Path Inside Buffer	N/A	3'	3'	5A735	
Paved Multi-Use Path Width	N/A	10'-14'	10'-14'	8'-14' paved shoul-	Consider a barrie
Barrier Protected Bicycle Lane (Cycle Track)	protected cycle tracks	eway Design Guide for Cj may be considered in lie adway has sidewalks that	der (both sides) and/or an 8'-10' multi-use trail with a 5' buffer from the	protected bicycle lane/cycle track. Otherwise use a minimum 5' shoul	
Bicycle Lane (widths do not include gutter pan)	bined parallel parking Posted Speed 35 mph		roadway	der or bike lane.	
RANSIT					
Dedicated Bus Lane		See Long Range Transit S	System: Include 24' for	bus rapid transit routes.	
DADWAY					
Maximum Number of Through Lanes	2-4	2-4	4	2-4	2-4
Desired Operating Speed	25-30 MPH	30-35 MPH	35-40 MPH	30-40 MPH	25-30 MPH
Lane Width	10'-11'	10'-11'	10'-12'	10'-12'	10'-11'
Outside Lane Width (heavy vehicles)	12'	12'	12'	12'	12'
Parallel Parking	7'-8'	7'-8'	-	-1	7'-8'
Median/Center Turn Lane	6'-18'	6'-18'	6'-18'	6'-18'	6'-18'

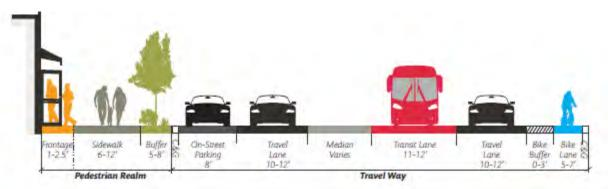
\*Include 2' if buildings, walls, or other vertical structures are planned adjacent to public ROW. Please see Building Shy Zone in Section 6.1.

A complementary set of standards is provided by the Albuquerque-Bernalillo County Comprehensive Plan (Comp Plan) and the supporting Development Process Manual (DPM), which provides street design and site development guidance regulations stemming from the policies of the Comp Plan. The comprehensive plan was last updated in 2017, and the DPM is currently being developed based on the recommendations of the comprehensive plan. The key concept that affects the future design of Paseo del Norte and Unser Blvd is the comprehensive plan's "Centers and Corridors" framework. The plan identifies Centers where high-density development is occurring or anticipated and establishes a system of Corridors within the city's roadway network. Each type of Center includes specific site development standards, while each Corridor has roadway standards – these standards are meant to support the character and function of the respective Centers and Corridors.

The roadway standards for Corridors differ based on whether the section of roadway is located within a Center or not. Paseo del Norte and Unser Blvd are classified as Commuter Corridors, while the area surrounding the intersection of the two roads is designated as a future Urban Center, the most intense area of development other than Downtown Albuquerque (just one other Urban Center is identified in the Comp Plan, and that is the Uptown district). The standards relating to these types of Corridors and Centers, as included in the DPM, are listed in Figure 2.



#### Figure 2 – Street Element Dimensions Along Major Roads (DPM)



Corridor Type	Location	Design	Pedestrian Realm			Travel W	ay	-
		Speed (MPH)	Frontage Zone	Sidewalk Width	Landscape / Buffer Zone	Bike Lane Width*	Bike Buffer	Travel Lane Width <sup>***</sup>
Premium Transit	Inside Center	30-35	1-2.5'	10-12	6-8	6-6.5'	0-3'	10-12
	Outside Center	35-40	1-2.5'	8-10'	6-8'	6-7'	1.5-3	10-12"
Major Transit	Inside Center	30-35	1-2.5	10-12	6-8	5-6.5	0-3'	10-12
	Outside Center	35-40	N/A	6-10'	6-8	6-7'	1.5-3	10-12
Multi- Modal	Inside Center	30-35	1-2.5'	10-12	6-8	5-6.5	0-3'	10-11'
	Outside Center	35-40	N/A	6-10'	6-8	6-7'	1.5-3	10-11'
Commuter	Inside Center	30-35	1-2.5	10'	6-8	5-6.5	1.5-3	10-12
	Outside Center	40-50	N/A	6'	6-8	6-7'	3-5	10-12
Main Street	Main Street	25-30	1-2.5	10-12	6-8	5-6.5	0-3'	10-11'
Other Arterial	Inside Center	30-35	1-2.5'	10'	6-8	5-6.5'	0-3'	10-11'
	Outside Center	35-40	N/A	6'	5-6'	6-7'	1.5-3	10-11'
Minor Arterial	Inside Center	30-35	1-2.5'	10'	6-8	5-6.5'	0-3'	10-11'
	Outside Center	35-40	N/A	6'	5-6'	6-6.5	1.5-3"	10-11'
Major Collector	Inside Center	25-30	1-2.5	10'	5-6	5'	0-3'	10-11'
	Outside Center	30-35	N/A	6	5-6	5-6'	0-3'	10-11
Minor Collector	Inside Center	25-30	1-2.5'	10'	5-6'	5'	0-3	10-11
	Outside Center	30-35	N/A	6'	5-6	5-6'	0-3'	10-11
Major Local	Inside / Outside Center	18-30	1-2.5' / N/A	5'	5-6'			See Local Road
Other Locals	Inside / Outside Center	15-25	1-2.5' / N/A	5'	4-6'	N/A	N/A	Section

\*Not including the gatter pan.
\*\* Dedicated bioycle infrastructure may be appropriate along some Major Local Streets. In these circumstances, use the design characteristics of a minor collector (inside center). See <u>Fart 7-Bull Local Streets</u> for more information



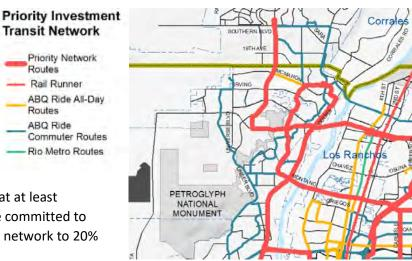
## Transit and Bicycle-Pedestrian

#### Transit

Part of the project alignment is marked as a "Priority Network Route". This includes Paseo del Norte from the east, turning north within the project study area at an unbuilt north-south roadway just east of Unser Blvd. The route then joins Unser Blvd and continues north into Rio Rancho.

The priority transit network includes routes that may receive federal funds set aside

from R-15-01 MTB. This resolution requires that at least 25% of the region's CMAQ and STP-U funds be committed to increasing transit's mode share on the priority network to 20% by 2040



#### **Bicycle-Pedestrian**

#### MTP Long Range Transportation System Pedestrian and Bike Projects

The 2040 MTP identifies linear pedestrian and bicycle infrastructure projects, as well as pedestrian intersection projects. Priority is given to grade-separated projects that "close gaps over physical barriers." Both Paseo del Norte and Unser Blvd within the project extents are identified as bikeway projects: on Paseo, west of Petroglyph National Monument until it terminates, and on Unser Blvd, from just south of Paseo del Norte to Paradise Blvd.

#### ABQ Bikeways & Trails Facilities Plan

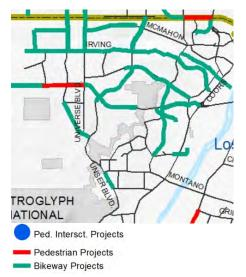
Paseo del Norte is listed as a future paved trail and future bike lane along the entire project extent, from Petroglyph National Monument in the east to as far as Atrisco Vista Blvd. Currently, a paved trail and buffered bike lane extend from the east up of Golf Course to the west edge of the monument. A future hiking trail is called out along Paseo through the monument, from Golf Course Rd to the edge of the monument. Similarly, Unser Blvd is designated as having both a future paved trail and bike lane facility. Unser has an existing bike lane north of Paradise Blvd. An overpass/underpass is proposed for the intersection of Paseo del Norte and Unser.

**Transit Network** 

Routes Rail Runner

Routes ABQ Ride

Priority Network





## Decision Making Process

The roadway design evaluation process, as detailed in the DPM, is included below in Table 3. This process includes the documents referred to above.

 Table 3 – Roadway Evaluation Process

Ste	ep	Actions Required by Roadway Designer					
1.	Consult the Long Range Roadway System	Determine functional classification and right-of-way ranges. If the roadway is classified as a principal arterial, determine whether the corridor is a regional principal arterial or a community principal arterial on the Long Range Roadway System (right-of-way needs vary depending on the regional role of the principal arterial). Identify existing right-of-way.					
2.	Consult the Comprehensive Plan Center and Corridors Network map	Determine relevant <u>land use designation</u> , including whether the corridor passes through transit station areas or identified Comp Plan Centers that have special guidance. Identify the <u>Corridor type</u> . The Corridor designation provides guidance on priorities by travel mode and other design characteristics. Check for references to the roadway on the Long Range Bicycle System, Bikeways and Facilities Trails Plan, MTP Priority Transit Network, and MTP Primary Freight Network.					
3.	Review the Priority Street Elements Matrix	Determine which modes of transportation and street design elements should be prioritized, depending on the Corridor type and Center designations.					
4.	Review Existing Conditions	Analysis should determine if changes to the configuration of the roadway are desired. Considerations include: roadway configuration, travel conditions, traffic volume, alternative mode infrastructure and transit service, landscaping and sidewalk width, and medians and turn lanes.					
5.	Design / Redesign	Complete roadway design to support intended roadway users and surrounding land use context. This may vary along the roadway corridor.					





4401 Masthead Street NE Suite 150 Albuquerque, NM 87109 505.348.4000 www.wilsonco.com